

Multidisciplinary approach for reconstructing past local land-use practices: two case studies from the Ligurian Apennines, north-western Italy

Article

Accepted Version

Molinari, C., Menozzi, B. I., Montanari, C., Branch, N. ORCID: https://orcid.org/0000-0001-8826-0365 and Stagno, A. M. (2025) Multidisciplinary approach for reconstructing past local land-use practices: two case studies from the Ligurian Apennines, north-western Italy. The Holocene. ISSN 0959-6836 doi: https://doi.org/10.1177/09596836251320326 Available at https://centaur.reading.ac.uk/121603/

It is advisable to refer to the publisher's version if you intend to cite from the work. See <u>Guidance on citing</u>.

To link to this article DOI: http://dx.doi.org/10.1177/09596836251320326

Publisher: Sage Publications

All outputs in CentAUR are protected by Intellectual Property Rights law, including copyright law. Copyright and IPR is retained by the creators or other copyright holders. Terms and conditions for use of this material are defined in the End User Agreement.



www.reading.ac.uk/centaur

CentAUR

Central Archive at the University of Reading Reading's research outputs online



Research Paper



The Holocene I-19
© The Author(s) 2025
Article reuse guidelines:
sagepub.com/journals-permissions
DOI: 10.1177/09596836251320326
journals.sagepub.com/home/hol



Multidisciplinary approach for reconstructing past local land-use practices: Two case studies from the Ligurian Apennines, north-western Italy

Chiara Molinari,^{1,2} Bruna Ilde Menozzi,^{1,2} Carlo Montanari,² Nicholas Branch³ and Anna Maria Stagno^{2,4}

Abstract

Characterising local pastoral activities and multiple management systems that shaped past and present landscapes is critical for better understanding main historical processes of biodiversification, species distributions and biomass. The aim of the present paper is to add new information on previous studies by combining biostratigraphical proxies (pollen, charcoal and non-pollen palynomorphs) with data from written historical records (cartographic and archival) and archaeological excavations for the last centuries from two sites located in the eastern Ligurian Apennines, north-western Italy. Additionally, a statistical approach was used to calculate the relative importance of temperature variations, fire dynamics, changes in arboreal coverage, presence of stagnant water/temporary pools and grazing pressure on selected groups of pollen taxa associated with different management practices for the specific study area. The use of a multiple analytical methodology allowed highlighting several phases of land-use, which could be related to different socioeconomic strategies sometime associated to historical conflicts between local communities. Our analyses identified indicator species of the past presence of cultivated fields, meadows, grazing areas and use of controlled fires, as well as heathlands and wetlands managed for pasture and agriculture, and provided evidences of the disappearance of landscapes more 'complex' than today, due to the abandonment of past management practices. These results have relevance for improving the ability to manage ecosystems during current and future environmental changes.

Keywords

archaeological investigations, cartographic and archival documents, ecosystems conservation, linear regression, multiple management systems, NPPs and charcoal analysis, pollen

Received 24 September 2024; revised manuscript accepted 9 January 2025

Introduction

Past management practices of environmental resources (clearance for arable and pastoral land, slash-and-burn, browsing and grazing by domestic animals, coppicing, pollarding, tree planting and cutting, agricultural practices) have been a major factor influencing European land cover change during the Holocene (Ellis et al., 2021; Keller et al., 2002; Roberts et al., 2018, 2019; Ruiz and Sanz-Sánchez, 2020; Vera, 2000) and, especially for the last thousands of years, these activities have affected the main historical processes of biodiversification, species distributions and biomass (Dambrine et al., 2007; Piovesan et al., 2018).

While for deeper timescales, palaeoecological proxies are the only available sources for exploring human-vegetation interactions (Edwards and MacDonald, 1991; Pini et al., 2017; Sadori et al., 2013), for more recent periods the combination of reconstructions based on microscopic biological remains with information from historical ecology, environmental archaeology and written records make new data available for a better understanding of the role played by land-use practices on ecosystems (Mazier et al., 2009; Mensing et al., 2018; Molinari and Montanari, 2016, 2018). The reconstruction of environmental changes linked to human activities based on pollen, charcoal and non-pollen palynomorphs (hereafter NPPs) is well established (among others

Bosi et al., 2019; Florenzano, 2019; Gauthier and Jouffroy-Bapicot, 2021; van Geel et al., 2003) and, for palynological studies, has mainly relied on the presence and abundance of the so called 'anthropogenic pollen indicators' (Behre, 1981, 1988; Huntley and Webb, 1988). Despite these taxa having been commonly used outside of their original calibration area (Feurdean et al., 2013; Li et al., 2015; López-Sáeza et al., 2018), Behre' indicators may not be suitable in these regions due to potential shifts in the response of plant taxa to environmental variables, such as vegetation, climatic and geographical gradients (Diekmann, 2003). For this

Corresponding author:

Chiara Molinari, Department of Earth, Environment and Life Sciences, University of Genoa, Corso Europa 26, Genoa 16132, Italy. Email: chiara.molinari@edu.unige.it

¹Department of Earth, Environment and Life Sciences (DISTAV), University of Genoa, Italy

²Laboratory of Archaeology and Environmental History (LASA), University of Genoa, Italy

³Department of Geography and Environmental Science, Whiteknights, University of Reading, UK

⁴Department of Antiquity, Philosophy and History (DAFIST), University of Genoa, Italy

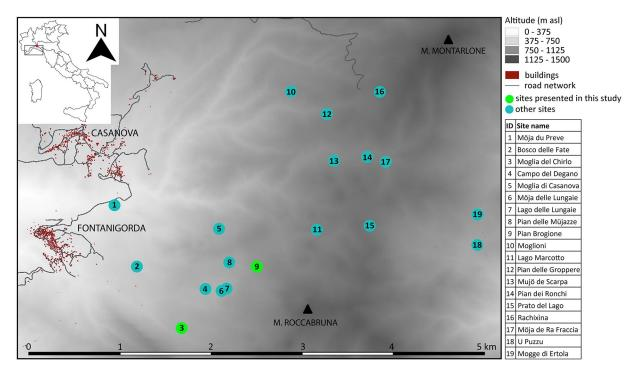


Figure 1. Location map of the biostratigraphic sites of historical-environmental interest investigated by LASA in the Upper Trebbia Valley, with the two case-studies presented in this paper highlighted (revisited after Cevasco et al., 2023).

reason, region-specific anthropogenic pollen indicators have been identified (Deza-Araujo et al., 2020; Mazier et al., 2009; Mercuri et al., 2013).

In this research framework, since 1995, the Laboratory of Archaeology and Environmental History (LASA, an Interdepartmental Research Centre of Genova University) has carried out several projects aimed at characterising past management systems of environmental resources, with particular focus on north-western Italy (Cevasco et al., 2019; Maggi et al., 2002; Moreno et al., 2005; Stagno, 2013). By adopting the perspective of historical ecology (Peterken, 1975; Rackham, 1980, 1994) and geographical-historical micro-analysis (Cevasco and Moreno, 2007; Quaini, 2018), LASA projects make use of a multidisciplinary approach involving archaeologists, archaeobotanists, botanists, historical ecologists, geologists, geographers and historians (Maggi et al., 2002; Cevasco, 2007, 2013). The results of these studies helped to better understand not only past ecosystem dynamics – underlying the existence of ancient agricultural and pastoral areas, together with multiple local systems of land-use important for the conservation and valorisation of Ligurian cultural landscapes (Cevasco, 2013; Cevasco and Molinari, 2009; Guido et al., 2002, 2013) but also to shed light on the consequence of their abandonment, offering significant contribution to the development of new strategies for environmental conservation, by also taking into account the social relationships linked to different management practices (Moneta and Parola, 2014; Cevasco and Moreno, 2013; Stagno and Tigrino, 2020).

Within this context, the aim of the present paper is to provide new information on the characterisation of local land-use activities and multiple management systems that shaped past and present landscapes at *Pian Brogione* and *Moglia del Chirlo*, two sites located in eastern Ligurian Apennines, north-west Italy. The dense network of sites of historical-environmental interest (Figure 1) was identified thanks to studies of historical topographic cartography and ecological ground observations (Cevasco, 2002; Marullo, 2002; Stagno, 2009; Tigrino et al., 2013). In particular, we focused on the reconstruction of local vegetation dynamics and changes in management practices, trying to link these variations to historical conflicts connected to ownership and access

rights to environmental resources of local communities by combining biostratigraphical proxies (pollen, charcoal and NPPs) with data from historical documents and archaeological excavations. Additionally, the use of independent datasets of temperature variations, fire dynamics, changes in arboreal coverage, presence of stagnant water/temporary pools and grazing pressure allowed us to statistically explore the relative importance of these potential drivers on selected groups of pollen taxa associated with different management practices for the specific study area. Finally, we assessed the role of main variations in land-use on vegetation diversity and how this might be managed for future ecosystems' enhancement by local stakeholders and decision makers. The results can contribute to nature conservation and the sustainable use of plant resources, important in the adaptation to socio-economic and climatic changes.

Sites description

The study sites are located in Genoa province, Upper Trebbia Valley, Casanova-Fontanigorda municipalities (Figure 1).

In the recent bioclimatic classification, the area is defined as temperate oceanic; weak semi-continental; thermotype upper supra-temperate; ombrotype lower hyper-humid (Pesaresi et al., 2017).

Both sites lie on loose sediments derived from the surroundings outcrops of basalts, serpentinites, sandstones and polygenic breccias and olistoliths (Elter et al., 2005, 2015).

Pian Brogione (44°32′45″N, 9°20′07″E; 1160 m a.s.l.) is a grassy plateau nowadays invaded by heathers (Calluna vulgaris (L.) Hull and Erica herbacea L.), junipers (Juniperus communis L.) and other woody species (e.g. Sorbus aria (L.) Crantz, Populus tremula L., Abies alba Mill. and – mostly – Pinus nigra J.F. Arnold, planted c. 1965–1970 AD by the Forestry Administration). On one side of the plateau grows an alder wood (Alnus glutinosa (L.) Gaertn.). The herbaceous layer is characterised by the presence of Serratula tinctoria L. and some protected species (e.g. Arnica montana L. and Dactylorhiza maculate (L.) Soó), together with several forage species (e.g. Lotus corniculatus L., Plantago serpentina All. and Briza media L.).

Table 1. Reconstruction of vegetation cover based on historical topographic maps, aerial photos and field observations during the last c. 200 years (modified after Cevasco, 2002, 2007).

Years AD	Vegetation cover	Source of information
2000	Heathland + brushland + sparse woodland	Fields observation
1995	Shrubby grassland + brushland + sparse woodland	Aerial photo Ligurian Region (scale 1:13,000 ca)
1986	Shrubby grassland + sparse woodland	Orthophoto map Ligurian Region (scale 1:10,000)
1954	Grassland	Aerial foto IGM Florence (scale 1:33,000 ca)
1936	Area without arboreal coverage	IGM Tablet, Florence (scale 1:25,000)
1878	Area without arboreal coverage	IGM Tablet, Florence, historical series (scale 1:50,000)
1853	Bushy/wooded pasture ('gerbido')	Gran Carta of Stati Sardi in Terraferma (scale 1:50,000)
1827	Scattered trees	Handwritten map (scale 1:9450) edited by the Sardinia Kingdom's military topographer Gustavo Scati

Moglia del Chirlo (44°32′20″N, 9°19′25″E; 1050 m a.s.l.) is a wetland dominated by a dense canopy of Alnus glutinosa (L.) Gaertn. (grown on few older stumps, several dying and rotting), bordering to the south with a shrubby coverage of Rubus idaeus L., to the east with a coverage of Rosa canina L. and Prunus avium L., and to the north with patches of Vaccinium myrtillus L. Plantations of Pinus nigra J.F. Arnold, Pinus sylvestris L., Larix decidua Mill., Abies alba Mill. and Picea abies (L.) H. Karst. dated back to c. 1930 AD are present in the surroundings.

At least since the 16th century until the beginning of the 20th century, these two areas were summer pasture points of a network of transhumance grazing routes between the Ligurian sea coast, the mountain and the Po valley and probably utilised also as watering pits (Cevasco, 2007, 2018; Moreno, 1990; Tigrino, 2007). Pian Brogione was a cattle pasture until the second half of 1970s and it is presently frequented by deer, while Moglia del Chirlo was used as cattle pasture and for temporary agricultural practices until the end of 1970s and it is currently frequented by wild boars (Cevasco et al., 2010; Montanari and Stagno, 2015). Since 1995, Pian Brogione and Moglia del Chirlo are included in the Special Area of Conservation (SAC) IT1331012 in the frame of the Natura 2000 network, and are located in a Restocking and Capture Zone (ZRC) for promoting the natural reproduction of small wild game. Furthermore, during the last years, the sites have been object of restoration and monitoring actions financed by the Liguria Region on European funds aimed at testing historical practices for innovative management of the local biodiversity, with the maintenance of stone artefacts (functional to the road network, to the management of grazing areas and to the water resource/ water perimeters) and the experimentation of management practices today disappeared, such as mowing and use of controlled fires (Cevasco, 2010; Parola, 2012). In particular, in 2010, prescribed fires were conducted at Pian Brogione on small test plots in order to (1) maintaining wooded grassland over the development of thorny shrubs and afforestation; (2) favouring protected and forage herbaceous species which tend to be overwhelmed by populations of Brachipodium sp. and Vaccinium myrtillus L.; (3) monitoring the effects of prescribed fires on wooded pastures and on different shrub and herbaceous species (Menozzi and Montanari, 2010; Parola, 2012). In this case, the reference model was the one previously used in coastal heathlands of western Norway (Kvamme and Kaland, 2009) and in the French Pyrenees (where, since the 1980s, a process of consultation and organisation of burnings has been put in place by organisations of the agricultural profession and local administrations in order to institutionalise the traditional land management practices by fire, better manage it and reduce its risks; Bal and Métailié, 2005; Metailie and Faerber, 2003).

Previously collected information

Cartographic sources

At *Pian Brogione*, the analysis of historical cartographic documents (Cevasco, 2002) allowed the reconstruction of vegetation dynamics between 1827 and 2000 AD (Table 1).

The handwritten map edited by the Sardinia Kingdom's military topographer Gustavo Scati in 1827 defines the site as 'scattered trees'. In 1853, the *Gran Carta of Stati Sardi in Terraferma* describes *Pian Brogione* as '*gerbido*'; this term may have different meanings, as it can indicate both 'uncultivated land' and 'bushy/ wooded pastures' (due to the absence of a term referring to an intermediate situation – like 'wooded pastures' or 'scattered trees' – caused by the affirmation of the dichotomous classification in 'woodland' and 'open areas' of the *Gran Carta*; Moreno et al., 1992). At this specific site, '*gerbido*' probably refers to a grazing (uncultivated) phase following a period of temporary cultivation characterised by the use of controlled fires (Cevasco, 2002, 2007).

Later, in the Military Geographic Institute (IGM) tablets dated 1878 and 1936, Pian Brogione is classified as an 'area without arboreal coverage'. These changes in the vegetation cover underline the progressive reduction of wooded pastures and areas with scattered trees, and their transformation in open areas in order to promote pastures and meadows, perhaps in connection with the drainage of wetlands for hay production associated with changes in husbandry organisation. In this period, in fact, it is registered an increasing role of cattle breeding and the affirmation of the mountain pasture systems ('monticazione') with winter stabling in the hamlet' sheds (while in the long-distance transhumance system winter quarters were located along the coast), and a consequent replacement of multiple land-uses with monocultures centred on hay production (Montanari and Stagno, 2015). The IGM aerial photo dated 1954 classifies Pian Brogione as a 'grassland' and confirms the presence of a sparse tree cover also at that period. On the contrary, the orthophoto map and the aerial photo dated 1986 and 1995, respectively, and the field observations carried out in recent years describe a post cultural situation, characterised by the progressive abandonment of pastures and the increasing presence of heathlands, shrublands, brushlands and sparse woodlands.

Archival sources

The study of different archival documents reported that the two selected sites are located inside a wide area of common-lands, historically belonging to the hamlet of Casanova, whose access rights were questioned by the families of the neighbouring village of Fontanigorda. Even if the origin of the conflict could be dated to the 17th century, its reconstruction was possible by analysing the fights taking place during the 1920s, when the Italian Kingdom established a specific magistrate (the 'Commissario per la liquidazione degli usi civici') to solve this type of

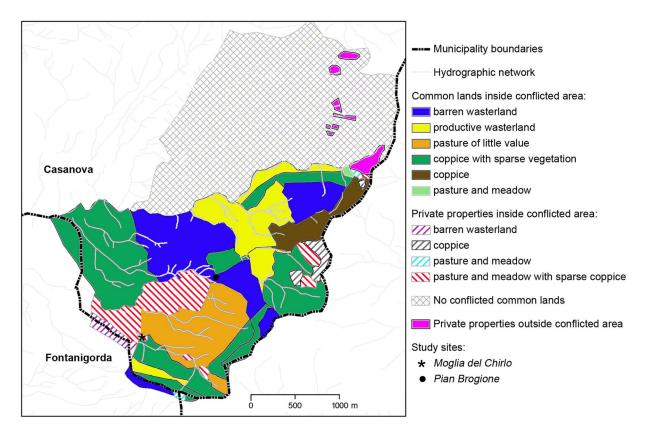


Figure 2. Cartographic representation of the topographic sketch by the surveyor Pietro Billi with land-use indications (May 1926) with the location of the two study sites (revisited after Montanari and Stagno, 2015).

jurisdictional disputes. While in that period it was a municipal controversy, in other phases it was more explicitly related to specific local social groups and kinships who characterised the socio-political organisation of this area (Beltrametti et al., 2021; Montanari and Stagno 2015; Tigrino et al., 2013). Until the end of the Ancien Régime, in fact, the two settlements (defined as ville) were part of the imperial mountain fiefdoms of Malaspina and - later - of the Doria-Pamphilj families. Thus, even if part of the Holy Roman Empire, they were poorly linked to the central administrative districts (Tigrino and Rocca, 2017) and their political and economic trajectories can be better understood in relation to the neighbouring Repubblica di Genova and to their privileges derived by the fact to be imperial fiefs. The feudal families, in fact, played also important roles in the Genoese political life (Raggio, 1990, 2018). During the post-medieval period, the hamlets network was organised in ville, enucleated settlements of limited demographic consistency, characterised by a sort of administrative independence and predominantly related to a single kinship (parentela). As in the present time, despite the process of privatisation experienced during the 19th century, many mountain fiefs were common-lands, whose access rights were historically shared by the inhabitants of a single villa, or together with other ville, or by members of a single kinship, in many cases with differentiated levels of access rights (Raggio, 1990, 1992, 2018; Tigrino et al., 2013).

Several disputes between Casanova and Fontanigorda related to the use of common-lands (e.g. grazing or woodland access rights, cultivations) are documented since at least the 17th century (Beltrametti et al., 2021). The conflicts increased at the beginning of the 19th century, when the two settlements were incorporated to the Kingdom of Sardinia (later Kingdom of Italy) and their territories were divided both administratively and ecclesiastically: Fontanigorda became an autonomous municipality and, after centuries of belonging to the hamlet of Casanova, was granted its independent parish, while Casanova was annexed to the

community of Rovegno (Beltrametti et al., 2021). However, despite this administrative separation, common-lands previously shared were not divided between the two new municipalities and conflicts increased, due to different economic aims for the exploitation of the area, locally defined as 'Selva di Roccabruna'. After the establishment of the Commissario, the local contenders solicited the intervention of a probationary officer to solve the dispute (at that time, mainly related to the cutting of trees). The intervention resulted in a precise mapping of the contested lands, considered the first step for a possible division between the competing parties. The survey was conducted by Pietro Billi, who, in 1926, drew up a topographic sketch (on a scale of 1:4000) based on cadastral plans (built on previous cadastral plans dated 1884-1895) and on-site visits, where he classified the land according to the main use of environmental resources and of the ownership (Figure 2). What emerges from the analysis of this document is an extremely complex organisation: while in not-contested areas the private properties are reduced to small enclaves, in the commonlands claimed by Casanova and contested by Fontanigorda a wide area today characterised by the presence of wetlands (included Moglia del Chirlo) are fragmented in different private lands, assigned to few local families, suggesting their specific role in the conflicts (Beltrametti et al., 2021). Another important aspect is that the classification used by the surveyor was based on the dichotomy cultivated/uncultivated and failed to recognise the complexity of multiple uses of the same piece of land (shifting between grazing, temporary cultivation, sowing of grasses, firewood, timber production and leaves for fodder), as highlighted by archaeological and historical ecology investigations (Cevasco, 2007; Moreno, 1990; Stagno, 2015). It is also interesting to note that the wetlands (certainly visible at that time) were not recognisable in Billi's sketch. In the contested commons, where also Pian Brogione is located, they are classified as 'barren wasteland', not distinguishable from the surrounding areas (Montanari and Stagno, 2015). Moglia del Chirlo, instead, is defined in Billi'



Figure 3. Drystone walls documented by the archaeological investigations at Moglia del Chirlo (Stagno, 2009). (a), (b) Portion of the drystone wall surrounding the wetland (UT33). (c) Bridle/water retaining wall located at the margin of the wetland (UT 56).

survey as a 'pasture and meadow with sparse coppice' within a larger parcel with the same land use, both privately owned (Montanari and Stagno, 2015). The same category is assigned to all the privately owned plots of land where wetlands are present. It is also interesting to note that the area of *Moglia del Chirlo* wetland is precisely delimited in the map (Figure 2). These enclaves may be evidence of the previous appropriation of part of commonlands, as well documented in other parts of Ligurian Apennines. This sort of 'usurpation' of commons by private individuals or by family groups — often resulted in the formation of new private properties — is frequent throughout European mountain during the *Ancien Régime* (Raggio, 1992; Stagno, 2015).

Lastly, the analysis of historical cadastral maps (dated 1884–1895) suggested that both *Pian Brogione* and *Moglia del Chirlo* were used as wet meadows for hay production, possibly in relation to the establishment of the mountain pasture systems ('monticazione') since the late 18th century (Montanari and Stagno, 2015). On the contrary, in the current cadastre (dated 1954AD), *Pian Brogione* is classified as 'barren wasteland', while *Moglia del Chirlo* (even if still defined as a private property inside the common-lands of Casanova) is described as 'pasture', pointing out – at both sites – to the abandonment of hay production (Beltrametti et al., 2021).

Archaeological investigations

Archaeological surveys were aimed to understand if the appropriation of certain lands in the area of *Pian Brogione* and *Moglia del Chirlo* (documented by archival sources) was related to the intensification of agriculture for hay production (also linked to a variation in rearing practices), or – instead – it was part of a previous process of exclusive access rights on some commonlands by the Fontanigorda families, as the presence of enclosures could suggest.

The archaeological surveys at *Pian Brogione* and *Moglia del Chirlo* highlighted that both wetlands presently contain traces of past pastoral and temporary cultivation practices (Stagno, 2009;

Beltrametti et al., 2021). Furthermore, in the area, a considerable growth of structures linked to local husbandry (mainly spaces dedicated to stables and barns associated with a transition from transhumant to sedentary breeding) was documented between the 18th century and the end of the 19th century (Cevasco, 2012; Stagno and Molinari, 2014; Tigrino et al., 2013). However, the presence or absence of fences and other artefacts around the sites allow a discussion about the relationship between collective, shared or private uses of the spaces, and the management practices of environmental resources (Beltrametti et al., 2014). In fact, Moglia del Chirlo (Figure 3), like all other wetlands privately owned, is partially bordered by low drystone walls coincident with the perimeter of the cadastral division (sort of 'fences' built for preventing the spread of livestock to the wetland or to the hay meadows, Montanari and Stagno, 2015), and is characterised by the presence of quite well-preserved bridles and filter walls (built to regulate water inflow and outflow from the wetland, Montanari and Stagno, 2015). Unfortunately, the excavation of these archaeological remains did not return datable artefacts (like pottery) or charcoal fragments, making impossible to establish a chronology (Beltrametti et al., 2021).

On the contrary, at *Pian Brogione*, despite traces of appropriation aimed at cultivation, no fence walls surrounding the wetland have been documented (Beltrametti et al., 2021).

Materials and methods

Biostratigraphic analyses

Analyses of pollen, NPPs, and micro- and macro-charcoal fragments were carried out at the selected sites with the aim of identifying specific palynological assemblages associated with past management practices. This analytical characterisation was also aimed to better correlate main land-use changes to the strategies of construction and legitimation of the ownership, which emerged from the study of the conflicts on the 'Selva di Roccabruna' and from the different archaeological remains identified in the area.

Table 2. Description of the profiles sampled for pollen, NPPs, micro- and macroscopic charcoal analyses.

Site	Depth (cm)	Description		
Pian Brogione	0–20	Water		
· ·	20–58	Brownish herbaceous peat, slightly humified		
	58–63	Grey-brownish silted clay with organic debris		
	63–80	Light orange-brownish silted clay with gravel		
	80-112	Light orange-brownish silted clay		
	112–130	Light orange-brownish silted clay with gravel		
	130–153	Light orange-brownish silted clay		
	153–178	Light orange-brownish silted clay with gravel		
	178–194	Dark brownish organic silted clay		
	194–260	Dark brownish/black herbaceous peat with silt and fine sand, slightly humified		
Moglia del Chirlo	0–30	Dark brownish peat, high humified		
	30–46	Dark brownish peat, slightly humified		
	46–65	Grey-brownish clay		

At Pian Brogione, a 260 cm sediment core was sampled from a wetland located at the south-west margin of the plateau, in a small Alnus incana (L.) Moench grove. The stratigraphy (Table 2 and Figure 7) indicates the presence of fine mineral sediment at the bottom of the profile (260–194 cm), followed by fine mineral sediment and gravel (194-63 cm), and by peat at the top of the sequence (63-20 cm). Two sediment slices (from 82.5 and 245 cm depth) were sent to the Radiocarbon Dating Laboratory of the University of Waikato (New Zealand) for accelerator mass spectrometry (AMS) radiocarbon dating. For this site, a preliminary pollen diagram (lacking absolute dating) was published in Branch et al. (2003), allowing to explore different phases of peat sedimentation and their possible correlation to human activities. In addition, microcharcoal counting and NPPs analysis (restricted to fire-indicators fungi, coprophilous fungi and eggs of cattle parasites) were carried out as part of a follow-up LASA research project, enabling the identification of main palynological indicators of the use of controlled fire and grazing in the area (Menozzi and Montanari, 2010).

At Moglia del Chirlo, a total of 65 cm of peat sediment core was recovered from the centre of the wetland. The stratigraphy (Table 2 and Figure 7) shows the presence of clay at the bottom of the profile (65–46 cm), followed by quite humified peat (46–30 cm), and by high humified peat at the top of the sequence (30–0 cm). One sediment slice (from 35 cm depth) was sent to LABEC (Laboratory of nuclear techniques for Environment and Cultural Heritage, Florence, Italy) and other two sediment slices (from 8 and 48 cm depth) were sent to the Radiocarbon Dating Laboratory of Lund University (Sweden) for accelerator mass spectrometry (AMS) radiocarbon dating.

For both sites, sediment samples (2 cm³) were prepared for pollen, NPPs and microscopic charcoal (fragments between 10 and 200 µm) analyses using standard pollen extraction techniques (Berglund, 1986). For Moglia del Chirlo, macroscopic charcoal (fragments>250 μm) samples (2 cm³) were prepared following Halsall et al. (2018) and processed with digital analysis estimation of particle area (mm² cm⁻³) by using the software ImageJ v.1.54 (Abramoff et al., 2004; Schneider et al., 2012). Palynomorphs were identified with pollen atlas (Moore et al., 1991; Reille, 1992-1995) and the collection and photos of the Palynological and Archaeobotanical Laboratory of Genoa University. NPPs identification was based on previously published articles (e.g. Barthelmes et al., 2006; Carrión and Navarro, 2002; Cugny et al., 2010; Doveri, 2004; Ellis and Ellis, 1998; Feeser and O'Connell, 2010; Gelorini et al., 2011; Haas, 1996; Hawksworth et al., 2016; Kuhry, 1997; Liu et al., 2019; Pals et al., 1980; Payne et al., 2012; Prager et al., 2006, 2012; Van der Wiel, 1982; van Geel and Aptroot, 2006; van Geel et al., 1981, 1983, 1989, 2003; van Geel, 1978) and on two online image databases (Shumilovskikh et al., 2022; Wieckowska-Lüth et al., 2020).

Diagrams with pollen percentages, NPPs concentrations (no/g), micro- and macroscopic charcoal concentrations (no/g and mm²/cm³, respectively) were constructed using TILIA software (version 3.0.1.; ©1991–2020 Eric C. Grimm). The pollen sum (Total Land Pollen or TLP) includes trees, shrubs and herbs, excluding aquatics, spores and indeterminable grains. The pollen data were divided into Pollen Assemblage Zones (PAZ) based on the results of the cluster analysis (CONISS, sum of square roots, Grimm, 1987).

The number of pollen types in sediment samples – the so-called palynological richness (Birks and Line, 1992) – is one of the simplest and widely used proxies of past vegetation and land-scape diversity (Berglund et al., 2008; Seppä, 1998; Veski et al., 2005). Palynological richness (Figure 7) was estimated by rarefaction analysis (Birks and Line, 1992). By removing the effect of different count sizes on the number of pollen taxa recorded, this method assesses the expected palynological richness if the pollen sum (usually the lowest total sum in the sequence) had been the same for each pollen sample (Odgaard, 2001).

Data analysis

In order to explore main land-use changes, for both sites we selected three groups of pollen taxa associated with different management practices for the specific study area, based on our knowledge of their relationship with different disturbances and their ecology (Nowak, 1987; Vagge and Mariotti, 2010): (1) taxa related to cultivated fields (i.e. Cerealia type, Cannabis type, Centaurea cyanus type, Papaveraceae), (2) anthropogenic/ruderal taxa (i.e. Artemisia, Plantago major type, Rumex type, Amaranthaceae, Urticaceae), and (3) taxa related to meadows/pastures (i.e. Plantago lanceolata type, Centaurea nigra/jacea type, Lotus sp., Helianthemum sp.). Due to the different production and dispersal of pollen amongst taxa and in order to achieve a closer approximation to land cover, for these reconstructions we used a simplification of the REVEALS model (Sugita, 2007) by applying correction factors developed by Binney et al. (2011) (Supplemental Table 1).

Concentrations of pasture-indicator NPPs (i.e. HdV-55A Sordaria type, HdV-113 Sporormiella type, HdV-261 Arnium type, HdV-368 Podospora type, TM-6 Delitschia type, HdV-546 Trichodelitschia), tree-cover-indicator NPPs (HdV-140 Valsaria cf. variospora, HdV-143 Diporotheca webbiae, EMA-3/4 Melanconium alni, HdV-44 cf. Ustulina deusta and Hyphomycetes cf. Bactrodesmium) and water-indicator NPPs (i.e. HdV-72 Alona rustica, Centropyxis sp., Neorhabdocoela (Microdalyella type 1-A, Gyratrix type 1-A, Strongylostoma), HdV- 28 Copepoda,

KIU-117, HdV-179, HdV-170 *Rivularia* type) were used as independent estimations of grazing pressure, arboreal coverage and presence of stagnant water/temporary pools, respectively (e.g. Blackford and Innes, 2006; Carrión and Navarro, 2002; Cugny et al., 2010; Di Rita et al., 2010; Ellis, 1971; Feeser and O'Connell, 2010; Haas, 1996; Hawksworth et al., 2016; Jaklitsch et al., 2015; Jankovska and Komarek, 2000; Mitchell et al., 2001; Mudie et al., 2002; Pem et al., 2019; Prager et al., 2006, 2012; Scott, 1992; Shumilovskikh and van Geel, 2020; van Geel, 1978; van Geel and Aptroot, 2006; van Geel et al., 1983, 1989, 1996, 2007; Wieckowska-Lüth et al., 2020).

Charcoal fragments preserved in sediments are widely assumed to provide a record of past fire occurrence (Whitlock and Larsen, 2001). Unlike pollen, which stratifies continuously in fairly constant amounts, charcoal is produced in large quantities but at irregular intervals, as a function of fire regimes (i.e. the characteristic frequency, size and intensity of fire). The fire regime results from complex interactions between long-term trends in climate and local fuel availability (Heyerdahl et al., 2008), and human use and control of fire (Bowman et al., 2011). According to several studies on charcoal dispersal and deposition (e.g. Blackford, 2000; Carcaillet et al., 2001; Clark et al., 1998; Gardner and Whitlock, 2001; Long et al., 1998; Ohlson and Tryterud, 2000; Patterson et al., 1987; Tinner et al., 1998; Whitlock and Millspaugh, 1996), smaller, lighter microscopic particles (generally transported over long distances from the fire) were considered an indication of regional/extra local fire events. Local fires activity was instead estimated based on larger and heavier macroscopic fragments (normally settled closer to the fire edge) and on fire-indicator NPPs (i.e. HdV-1 Gelasinospora sp. (Kuhry, 1997; Shumilovskikh and van Geel, 2020; Shumilovskikh et al., 2015; van Geel, 1978) and charred coniferous

Finally, mean July air temperature reconstructions (Figure 7) based on fossil chironomid midges from Lago Verdarolo in the Tuscan–Emilian Apennines (Samartin et al., 2017) were used as a proxy for climate variations (Eggermont and Heiri, 2012).

Statistics

The R package relaimpo (Grömping, 2006) implements different metrics for assessing the relative importance of predictors in linear models. For our analyses, relaimpo was chosen to calculate the relative importance (RI) of climate variability (mean July air temperature), regional/extra local fire activity (microscopic charcoal), local fire activity (macroscopic charcoal and fire-indicator NPPs), grazing pressure (pasture-indicator NPPs), arboreal coverage (tree-cover-indicator NPPs) and presence of stagnant water/temporary pools (water-indicator NPPs) on selected groups of plant taxa associated with different management practices ('corrected'

pollen data). To select the 'optimal' model given all possible sets of predictors, we used the Akaike's Information Criterion (AIC) values (Akaike, 1973). AIC incorporates both model fit and model complexity, with more complex models being penalised relative to simpler ones. Given a set of candidate models for the data, the one with the lowest AIC value was selected as the 'optimal' model, i.e. the most appropriate one in explaining the variation in the selected groups of plant taxa associated with different management practices during the time period recorded (Anderson, 2008; Zuur et al., 2009). As multiple tests were performed based on the same dataset, we increased the rate of type I error. To control this error rate, we adjusted the *p*-values by using the Holm-Bonferroni correction (Holm, 1979), a standard procedure which incrementally decreases the α levels to reach significance. The metric (lmg) proposed by Lindeman et al. (1980) decomposed the explained variance (R^2) into non-negative contributions based on semi-partial correlation coefficients that automatically sum to the total R^2 . p-values indicating whether predictors differed significantly from each other in their contributions (in an exploratory sense) were obtained by bootstrap resampling. Information about the direction of the relationship between the variables (positive or negative correlation) was assessed by the value of the correlation coefficients (r).

Due to the limited number of NPPs taxa identified for the *Pian Brogione*' sequence (because of the specific research objective of the previous research, Menozzi and Montanari, 2010), the statistical analyses were run only for *Moglia del Chirlo*.

Results

Dating

AMS radiocarbon dates were calibrated into calendar years (cal. BP) using Clam software v.2.3.2 (Blaauw and Christen, 2011) (Table 3). For each site, the relationship between the calibrated calendar age and depth of sediment is presented in Supplemental Figure 1.


Pollen, non-pollen-palynomorphs, micro- and macroscopic charcoal

Pollen percentages are graphically displayed together with microand macroscopic charcoal concentrations (no/g and mm²/cm³, respectively) in Figure 4. Pollen assemblage zones (PAZ) are defined to facilitate the description and the interpretation of major vegetation and land-use changes. NPPs concentrations (no/g) are displayed in Figure 5.

Pian Brogione. PB1 (180–260 cm, *c.* 1210–1380 AD): Arboreal taxa reach ~43% of TLP and are dominated by *Fagus* and *Quercus* dec., with *Alnus*, *Corylus*, *Pinus* and *Abies*, and small amounts

 Table 3. AMS radiocarbon dates and their calibration into calendar years (cal. BP).

Site	Lab. no.	Depth (cm)	Material dated	Uncal. I4C-yr BP	Cal. BP	Probability (%)
Pian Brogione	Wk-25049	80–85	Bulk sediment	279 ± 30	356–442	53.3
					285-332	38.3
					156–166	3.3
	Wk-25050	240-250	Bulk sediment	790 ± 47	665–783	95
Moglia del Chirlo	LuS 17943	8	Bulk sediment	55 ± 30	225-256	27.5
					110-139	25.8
					87-109	6.3
					77–85	2.2
					33–73	33.I
	Fi3425	35	Burned wood	315 ± 40	299-473	94.9
	LuS 17942	48	Bulk sediment	360 ± 35	422-494	44.3
					316-410	50.6



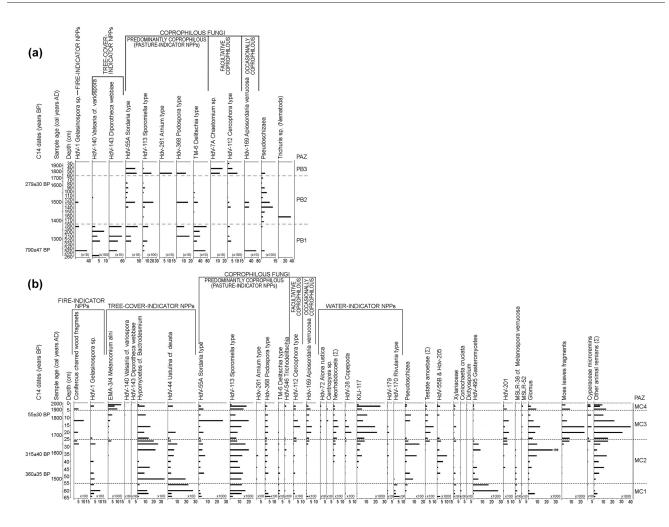


Figure 5. NPPs concentrations (no/g). (a) Pian Brogione. (b) Moglia del Chirlo.

of Fraxinus. A peak in Castanea (20%) is recorded around 1290 AD. Shrubs (6%) are mainly represented by Ericaceae (3.5%) and Juniperus (1.5%). Herbs make up over 50% of the TLP and are dominated by Poaceae, with *Plantago* and Cichorieae, and low percentages of Artemisia, Rosaceae, Ranunculaceae and Asteroideae. Some Cerealia pollen grains have also been identified. Quite high amounts of Cyperaceae and ferns are present (~33% and 20%, respectively). Palynological richness reaches its maximum around 1310AD, and it is generally high during the whole period. Among NPPs, HdV-140 Valsaria cf. variospora, TM-6 Delitschia type, HdV-143 Diporotheca webbiae, HdV-169 Apiosordaria verruculosa, Hdv-1 Gelasinospora sp. and HdV-368 *Podospora* type have their highest value during this phase. HdV-113 Sporormiella type, HdV-55A Sordaria type, HdV-112 Cercophora type and Pseudoschizaea are also present, but with lower concentrations. Microscopic charcoal values are discontinuous, but quite high comparing to the following phases (with a peak around 1240AD).

PB2 (60–180 cm, c. 1380–1740 AD): An increase in arboreal taxa (~52% of TLP, dominated by *Abies*, with *Pinus*, *Fagus*, *Alnus* and *Corylus*, with low percentages of *Quercus* dec. and *Fraxinus*) and a peak in *Castanea* (~55%) around 1700 AD characterise this period. A slight increase in Ericaceae (4%) and decrease in *Juniperus* (0.5%) are also registered. Herbs (~44%, mainly Poaceae, *Plantago* and Cichorieae, with small amounts of Asteroideae, Fabaceae and Rosaceae), Cyperaceae (26%) and ferns (12%) decrease. Few Cerealia pollen grains have been identified also in this phase. Palynological richness has its minimum around 1450 AD, and it is generally low compared to the previous period. NPPs are mostly represented by *Pseudoschizaea*, together

with HdV-113 *Sporormiella* type, HdV-55A *Sordaria* type and HdV-368 *Podospora* type. Decreasing values comparing to the previous phase are instead registered for HdV-112 *Cercophora* type, HdV-169 *Apiosordaria verruculosa*, TM-6 *Delitschia* type, HdV-1 *Gelasinospora* sp., HdV-140 and *Valsaria* cf. *variospora*. HdV-531 *Trichuris* sp. (*Nematoda*) has also been identified. Microscopic charcoal concentrations are lower than during the first phase and are characterised by a discontinuous trend, with two peaks around 1480AD.

PB3 (20–60 cm, c. 1740 AD–present): A decrease in arboreal taxa (40% of TLP, dominated by *Pinus*, *Fraxinus*, *Alnus* and *Quercus* dec., with low percentages of *Fagus*, *Juglans* and *Corylus*) and ferns (2%) is registered during this phase. *Abies* totally disappears. Shrubs (11%, with a maximum in Ericaceae at the top of the sequence) and herbs (49%, dominated by Poaceae and *Plantago*, with Rosaceae, Cichorieae, Ranunculaceae, *Artemisia* and Amaranthaceae) increase, as well as Cyperaceae (52.5%). Palynological richness rises until *c*. 1850 AD and then constantly decreases until the present time. The most common NPPs are HdV-113 *Sporormiella* type, HdV-112 *Cercophora* type, HdV-55A *Sordaria* type, HdV-7A *Chaetomium* sp., HdV-261 *Arnium* type and HdV-368 *Podospora* type. *Pseudoschizaea* is present, by with lower values than before. Microscopic charcoal concentrations are generally low compared to the previous phases.

Moglia del Chirlo. MC1 (55–65 cm, c. 1430–1480 AD): The pollen record is dominated by herbaceous taxa (over 61% of TLP), mainly composed by Poaceae, with *Plantago* and Cichorieae, together with small amounts of Asteroideae. Some Cerealia pollen grains have also been identified. Arboreal taxa (~34% of TLP)

are dominated by Quercus dec., Pinus and Corylus, with small percentages of Alnus, Fagus, Castanea, Ulmus and Fraxinus. Ericaceae reach ~5% of the total pollen sum. Cyperaceae make up ~7% and ferns ~11.5%. Palynological richness is characterised by generally low values compared to the following phases. Among NPPs, HdV-495 Gasteromycetes, HdV-170 Rivularia type, HdV-44 cf. Ustulina deusta, Xilariaceae, MSLR-38 cf. Melanospora verrucispora, TM-6 Delitschia type, Coniochaeta cruciata and HdV-1 Gelasinospora sp. have their highest value during this phase. HdV-113 Sporormiella type, HdV-368 Podospora, Glomus, HdV-55A Sordaria type, other animals remains, HdV-55B & HdV-205, Hyphomycetes cf. Bactrodesmium, HdV-169 Apiosordaria verruculosa and HdV-112 Cercophora type are also present with quite high concentrations (but lower compared to the following periods). Microscopic charcoal concentrations are quite high and increasing throughout the period; macroscopic charcoal values are high, with two peaks at the bottom of the sequence.

MC2 (25-55 cm, c. 1480-1670 AD): This period is characterised by a further increase in herbs (~71% of TLP, mainly Poaceae, with Plantago and Cichorieae, and small amounts of Asteroideae, Ranunculaceae, Rosaceae and Amaranthaceae). Some Cerealia pollen grains have also been identified. A rise in Cyperaceae (~21%, progressively increasing) and a decrease in ferns (~9%) is registered. Ericaceae decrease (~2.5%, mainly Calluna), while Juniperus (~1%) is first recorded. The percentages of arboreal taxa also decline (~26%, dominated by Castanea, Alnus, Pinus and Quercus dec., and small percentages of Fraxinus, Corylus, Fagus and Salix). Palynological richness is higher than previously but discontinuous, with peaks around 1500, 1540 and 1580AD (maximum value for the whole sequence), and a minimum around 1615AD. NPPs are mostly represented by Glomus, HdV-113 Sporormiella type, HdV-55B & HdV-205, Hyphomycetes cf. Bactrodesmium and Pseudoschizea. Other animals remains, HdV-55A Sordaria type, HdV-495 Gasteromycetes, KIU-117, HdV-368 Podospora type, HdV-201, mosses leaves fragments, Neorhabdocoela, HdV-112 Cercophora type, Xilariaceae, HdV-44 cf. Ustulina deusta, Testate amoebae, HdV-169 Apiosordaria verruculosa, TM-6 Delitschia type, MSLR-38 cf. Melanospora verrucispora, HdV-549 Trichodelitschia and Cyperaceae microremains are also present but with lower concentrations compared to the other periods. Microscopic charcoal concentrations are characterised by discontinuous but generally high values (peaks around 1520 and 1560 AD); macroscopic charcoal values are low, with an increase around 1650AD.

MC3 (5–25 cm, c. 1670–1900 AD): During this phase decreasing values are recorded for herbs (~59%, largely dominated by Poaceae, with Cichorieae, Plantago, Amaranthaceae and Ranunculaceae). Some Cerealia pollen grains have been identified. Instead, arboreal taxa make up over 36% of TLP and are dominated by Alnus, with Castanea, Pinus, Quercus dec., and small amounts of Fraxinus and Fagus. Ericaceae remains constant (~2.5%), while *Juniperus* increases (~2%). Cyperaceae (~53%) are characterised by maximum values during this phase, while ferns decrease (~6.5%). Palynological richness is still quite high and discontinuous (lower values compared to the long-term mean around 1680, 1750 and 1820 AD, and peaks c. 1720 and 1790 AD). In this period the most common NPPs are other animal remains, KIU-117, mosses leaves fragments, HdV-55A Sordaria type, Testate amoebae, Neorhabdocoela, HdV-169 Apiosordaria verruculosa, HdV-201, HdV-112 Cercophora type, HdV-368 Podospora type, HdV-28 Copepoda, EMA-3/4 Melanconium alni, HdV-72 Alona rustica and HdV-179. Quite high concentrations of HdV-113 Sporormiella type, Glomus, Cyperaceae microremains, Hyphomycetes cf. Bactrodesmium, HdV-55B & HdV-205, Xilariaceae and MSLR-52 are also present (but lower compared to the previous phases). Microscopic charcoal values are characterised

by more stable values, decreasing towards the end of the period; macroscopic charcoal concentrations are low.

MC4 (0-5 cm, c. 1900 AD-present): During this period arboreal taxa reach their highest values (~53% of TLP) and are dominated by Alnus, with Pinus, Castanea and Quercus dec., and small amounts of Fraxinus and Fagus. Ericaceae and Juniperus decrease (both <1%). A decline is also recorded for herbs (~45.5%, mainly Poaceae, with Cichorieae, *Plantago* and Ranunculaceae, and small percentages of Rosaceae). Few Cerealia pollen grains have been identified. Cyperaceae are characterised by decreasing values (22%), while ferns remain constant (~6.5%). The mean value of palynological richness for this period is slightly lower than previously, with a peak c. 1920 and a decrease c. 1970 AD. NPPs are mostly represented by HdV-113 Sporormiella type, KIU-117, EMA-3/4 Melanconium alni, other animals remains, mosses leaves fragments, Glomus, HdV-55A Sordaria type, HdV-169 Apiosordaria verruculosa, Cyperaceae microremains (with mean higher value compared to the previous phases), HdV-112 Cercophora type, HdV-201, Neorhabdocoela, HdV-368 Podospora type, HdV-55B & HdV-205, HdV-55B & HdV-205, Xilariaceae, Testate amoebae, HdV-495 Gasteromycetes, HdV-549 Trichodelitschia and MSLR-52 (the last two with higher concentrations compared to the previous periods). Both microscopic and macroscopic charcoal concentrations are low and decreasing towards the most recent times.

Data analysis

For Moglia del Chirlo, the results of the statistical analyses between the three selected groups of plant taxa associated with different management practices and climate variability, fire activity, grazing pressure, changes in arboreal coverage and presence of stagnant water/temporary pools are presented in Figure 6 and Table 4. At this site, the occurrence of taxa related to cultivated fields (i.e. Cerealia type, Cannabis type, Centaurea cyanus type and Papaveraceae) was associated with a combination of local fire activity (based on NPPs (21.65%, significant negative correlation) and on macrocharcoal fragments (6.88%, not significant positive correlation)) and extra-local fire activity (6.89%, not significant positive correlation). Instead, mean July air temperature (45.95%, significant positive correlation) and tree coverage (12.34%, significant negative correlation) account for most of the variance in the presence of anthropogenic-ruderal taxa (i.e. *Plan*tago major type, Rumex type, Amaranthaceae, Urticaceae). Finally, tree coverage (18.46%, significant negative correlation) is the strongest indicator of the presence of taxa related to meadows and pastures (i.e. Plantago lanceolata type, Centaurea nigra/jacea type, Lotus sp., Helianthemum sp.).

Discussion and interpretation

The observed changes in pollen, non-pollen palynomorphs and charcoal data allowed a comprehensive environmental history to be built and, in combination with information acquired from historical and archaeological data, helped us to address some specific issues posed in this study.

Vegetation structure and composition has significantly changed through time at the two selected sites and these variations are due to changes in land-use, fire management and altered water levels for pastoral purposes. These most important modifications are presented in Figure 7 (a and b), where lithology, climate variations, fire dynamics, palynological richness, sum of trees, shrubs, herbs, trends of taxa related to cultivated fields, anthropogenic/ruderal taxa, taxa related to meadows/pastures and hydro-hygrophilous taxa are summarised together with concentrations of fire-indicator NPPs, tree-cover-indicator NPPs, pasture-indicator NPPs and water-indicator NPPs.

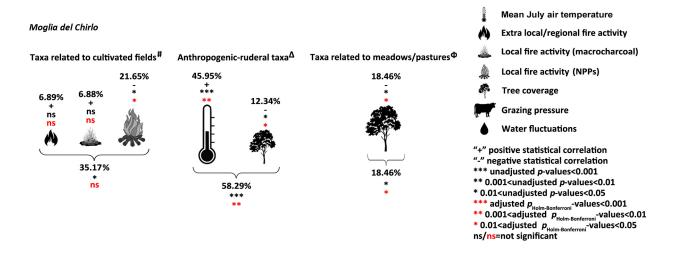


Figure 6. Best-fitted models according to the AIC and results of the relative importance analysis. The significance values, the direction of the relationship and the proportion of variance explained by each predictor are indicated.

#: Cerealia type, Cannabis type, Centaurea cyanus type, Papaveraceae; Δ: Plantago major type, Rumex type, Amaranthaceae, Urticaceae; φ: Plantago lanceolata type, Centaurea nigraljacea type, Lotus sp., Helianthemum sp.

Table 4. Best-fitted model according to the AIC and results of the relative importance analysis for Moglia del Chirlo.

Group of taxa associated with different management practices	'Optimal' model	Predictors	lmg	r	p-value	adjusted <i>p</i> -value
Taxa related to cultivated fields#	Extra-local fire activity,				0.048	0.143
	local fire activity (charcoal) local fire activity (NPPs)	Extra-local fire activity	6.64	+0.25	0.166	0.332
		Local fire activity (charcoal)	6.88	+0.26	0.193	0.332
		Local fire activity (NPPs)	21.65	-0.46	0.011	0.043
Anthropogenic-ruderal taxa [∆]	Mean July air temperature,				0.0006	0.001
	tree coverage	Mean July air temperature	45.95	+0.68	0.0002	0.001
		Tree coverage	12.33	-0.35	0.013	0.013
Taxa related to meadows/ pastures [†]	Tree coverage	·	22.75	-0.48	0.033	0.033

The proportion of each predictor to the total explained variance (lmg), the correlation coefficient (r) and the significance value (both unadjusted p-values and adjusted p-value calculated with the Holm-Bonferroni method) are shown. Significant p-values (<0.05) are highlighted in bold.

#: Cerealia type, Cannabis type, Centaurea cyanus type, Papaveraceae; Δ: Plantago major type, Rumex type, Amaranthaceae, Urticaceae; φ: Plantago lanceo-lata type, Centaurea nigra/jacea type, Lotus sp., Helianthemum sp.

In particular, at *Pian Brogione*, between c. 1210 and 1380AD the landscape is dominated by a quite dense arboreal coverage (mainly Fagus and Quercus), also attested by high concentrations of tree-cover-indicator NPPs. At the same time, the peak in Castanea pollen around 1290AD suggests the existence of sweet chestnut cultivations (at the altitudinal upper limits of fructification of the species in this area of the Apennines), while the identification of Cerealia pollen grains between 1210-1240AD and 1320-1340AD indicates the possible presence of agricultural areas in the surroundings. Additionally, the occurrence of anthropogenic/ ruderal taxa (i.e. Rumex type, Amaranthaceae and Urticaceae), taxa related to meadows and pastures (i.e. Plantago lanceolata type and Helianthemum sp.) and coprophilous fungi points to the presence of pastoral activities close to the sampled site. The high (with a maximum at c. 1240AD) but discontinuous values of microcharcoal concentrations and the identification of Gelasinospora (peaks at 1240 and 1370 AD) suggest the use of fire for temporary agricultural practices or for controlling the heathland and opening up of new grazing areas. Furthermore, the abundance of Cyperaceae and other hydro-hygrophilous taxa points at the presence of a humid environment. Finally, the discontinuous values of palynological richness (with a minimum c. 1260 and a maximum c. 1310AD) are probably connected to modifications in vegetation openness during this period. Variations in palynological richness have in fact been previously explained in terms of changing forest

density and presence of spatial heterogeneity and mosaic-vegetation structure (Birks and Line, 1992; Meltsov et al., 2011; Odgaard, 1999; Veski et al., 2005).

Between c. 1380–1740 AD, the simultaneous local presence of Abies, Pinus and Fagus, together with Ericaceae, Juniperus and taxa related to meadows and pastures (mainly Plantago lanceolata type) suggests the existence of wooded-meadows close to the sampled site. However, the scarcity of coprophilous fungi compared to the previous phase may indicate a lesser frequentation of domestic animals in this period, while the low percentages of Cerealia suggest a reduction of agricultural activities. Instead, the peak in Castanea around 1700AD points again to the existence of sweet chestnut cultivations, maybe in the form of wooded-meadows managed with controlled fires (suggested by the discontinuous trend in microscopic charcoal concentrations and the sporadic presence of *Gelasinospora*). This spread of sweet chestnut groves in the area is probably connected to a phase of demographic expansion between 1650 and 1750AD attested for the Casanova parish and recorded by archival documents (Bagnara Mattrel, 1998). Furthermore, the oscillation in the percentages of Cyperaceae and other hydro-hygrophilous taxa and the high concentrations of Pseudoschizea suggest seasonal fluctuations of the water level (Di Rita et al, 2010; Revelles and van Geel, 2016; Scott, 1992), probably linked to land-use management. Palynological richness decreases at the beginning of this period, when the

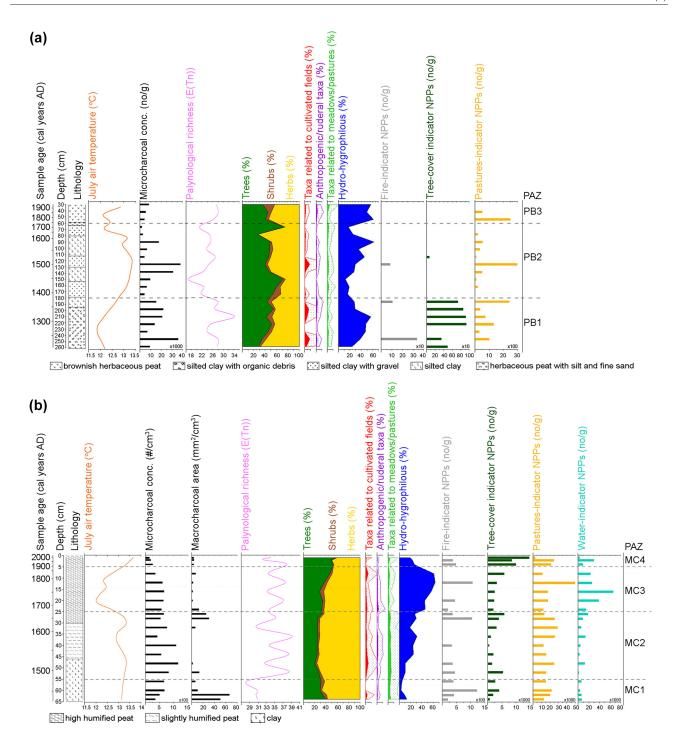


Figure 7. Summary diagrams showing information on the lithology and trends of mean July air temperature (°C), micro- and macroscopic charcoal fragment concentrations (no/g and mm²/cm³, respectively), palynological richness (E(Tn)), pollen percentages of total trees, shrubs, herbs, taxa related to cultivated fields ('corrected' pollen data), anthropogenic/ruderal taxa ('corrected' pollen data), taxa related to meadows/ pastures ('corrected' pollen data), hydro-hygrophilous taxa, and concentrations (no/g) of fire-indicator NPPs, tree-cover-indicator NPPs, pastures-indicators NPP, water-indicators NPP. Pattern outlines indicate ×5 exaggeration. (a) *Pian Brogione*. (b) *Moglia del Chirlo*.

landscape is characterised by a higher arboreal coverage, and reaches its minimum c. 1450AD simultaneously with a peak in *Abies* and *Pinus* percentages. Then its values rise, pointing to more open conditions, with higher landscape diversity. Another decline in palynological richness is registered around 1700AD, concurrently with the presence of a denser arboreal cover due to the peak in *Castanea*.

Since 1750AD onwards, the site is characterised by the presence of a rather sparse woodland, dominated by *Pinus, Fraxinus, Alnus* and *Quercus. Castanea* and Cerealia abruptly decrease, pointing to the abandonment of sweet chestnut groves and

temporary agricultural practices, as registered by the historical topographic map dated to 1827AD (Table 1). The subsequent increase in Ericaceae and in taxa related to meadows/pastures (only represented by *Plantago lanceolata* type) indicate the presence of heathlands and grazing areas, as described by the historical map dated 1853AD (Table 1). Simultaneously, the low values of microcharcoal concentrations and the disappearance of *Gelasinospora* indicate a less frequent use of fire for controlling the heathland. Rising percentages of Cyperaceae and other hydrohygrophilous taxa, and decreasing concentrations of *Pseudoschizea* point to the presence of a humid environment (Revelles

and van Geel, 2016), possibly connected to the creation of wet meadows for hay production attested by historical cadastral maps dated 1885–1895 (but not by the archival sources that classified the site as 'barren wasteland' (Figure 2), like all the wetlands inside the contested common-lands). As recorded by the cartographic sources and recent fields observations (Table 1), since the end of the 19th century, trees and herbs percentages decrease, while shrublands continue to increase, showing the gradual transformation of the area from grassland/pasture (even if the cadastral maps dated 1954AD already describe the site as 'barren wasteland') to heathland, brushland and sparse woodland in 2000AD. During this last phase, palynological richness is characterised by quite high values, probably connected to the presence of an open patchy landscape.

Moglia del Chirlo, instead, between c. 1430–1480 AD, is characterised by the presence of a scattered arboreal coverage dominated by Quercus dec., Pinus and Corylus, also attested by an increase in tree-cover-indicator NPPs throughout this period. The presence of taxa related to meadows/pastures (i.e. Plantago lanceolata type and Centaurea nigra/jacea type) and of coprophilous fungi suggests the use of management practices of environmental resources in the area. This is also confirmed by increasing microscopic charcoal concentrations and by peaks in macroscopic charcoal fragments and in fire-indicator NPPs around 1450AD, probably linked to the use of controlled fire for opening up of new grazing areas at the local scale. Finally, the low percentages of hydro-hygrophilous taxa and of water-indicator NPPs attest the existence of a quite dry environment. Palynological richness is characterised by low values, possibly connected to the presence of a quite homogenous landscape (Veski et al., 2005).

Between c. 1480–1670 AD the site is characterised by a scarcer arboreal coverage (also testified by a general decrease in treecover-indicator NPPs) and by an increase of taxa related to meadows/pastures (i.e. Plantago lanceolata type and Centaurea nigra/ jacea type), anthropogenic/ruderal taxa (i.e. Plantago major type, Rumex type, Amaranthaceae and Urticaceae) and taxa related to cultivated fields (i.e. Cerealia type, Humulus/Cannabis type and Centaurea cyanus type). This, together with low percentages of Ericaceae and Juniperus and quite high concentrations of coprophilous fungi, suggests the occurrence of meadows, grazing and agricultural areas close to the sampled site. The discontinuous but generally high microcharcoal values (compared to the other phases) and the low concentrations of macrocharcoal fragments and of fire-indicator NPPs (with only a peak at c. 1650) indicate a more sporadic use of controlled fire for management practices, at least close to the sampled site. Furthermore, the discontinuous values of hydro-hygrophilous taxa and of water-indicator NPPs suggest the presence of temporary pools. Finally, palynological richness in characterised by discontinuous values (with minimum c. 1520, 1560 and 1615, and peaks c. 1500, 1540 and 1580), probably due to changing vegetation openness during this period.

Between c. 1670–1900AD a progressive rise of arboreal coverage (mainly Alnus) and of tree-cover-indicator NPPs is recorded at Moglia del Chirlo. A slight increase in taxa related to cultivated fields (i.e. Cerealia type and Papaveraceae) and anthropogenic/ ruderal taxa (i.e. Rumex type and Amaranthaceae) points to the existence of agricultural areas close to the sampled site. Ericaceae and Juniperus increase, while taxa related to meadows/pastures (only represented by some pollen grains of Plantago lanceolata type) are characterised by a decrease, suggesting a possible reduction of grazing areas. Similarly, the decline in micro- and macroscopic charcoal concentrations indicates a decreasing use of controlled fire for management practices. The exponential increase in hydro-hygrophilous taxa together with high values of water-indicator NPPs between 1750 and 1790AD suggest the occurrence of stagnant water at the sampled site, possible related to the construction of filtering walls built to regulate water inflow

and outflow from the wetland as recorded by the archaeological investigations (Figure 3). These peaks are probably also connected to the presence of wet meadows for hay production attested by archival (Figure 2) and cadastral documents, in order to emphasise the productive use and economic importance of private properties. Finally, discontinuous values of palynological richness point to changing vegetation openness during this period, consistent with the use of cyclical management practices based on the rotation, on the same plot, of woodland, grassland and temporary cultivations.

Since c. 1900AD onwards, the site is characterised by an exponential increase of alder woodlands (also supported by the presence of conidia of Melanconium alni, Prager et al., 2006). The decreasing presence of Cerealia and anthropogenic/ruderal taxa (only few pollen grains of *Rumex* type and Amaranthaceae) suggests a progressive abandonment of land-use practices (with the exception of tree management and grazing activities, as attested by the cadastral maps dated 1954AD where the area is classified as a 'pasture'). Furthermore, the decline in micro- and macroscopic charcoal concentrations and in fire-indicators NPPs is possibly linked to the abandonment of the use of controlled fire. The progressive decrease in hydro-hygrophilous taxa until the present time (with a similar trend to water-indicator NPPs) indicate the gradual reduction of stagnant water at the sampled site, probably as a consequence of the abandonment of the filtering walls, which previously regulated the outflow of the water from the wetland (Figure 3). Finally, palynological richness decreases at the end of this period, pointing to closer forest conditions with lower landscape diversity, as suggested by other studies (Valsecchi et al., 2010).

Conclusions

This paper explored the relationships between vegetation dynamics and changes in management practices detectable from palynological analyses, and studied the access rights to environmental resources emerged from archival and archaeological sources. Past changes connected to land-use activities started a progressive process of landscape transformation, involving deforestation or burning in order to open clearings for agriculture, grazing or meadows close to the sampled areas. Likewise in other European contexts (Hjelle et al., 2012; Novenko et al., 2017; Revelles, 2021), indicator species of past agro-sylvo-pastoral systems have emerged in the form of wooded-pastures, temporary and permanent cultivations, as well as heathlands and wetlands managed for pasture and agriculture both at Pian Brogione and Moglia del Chirlo. Additionally, as pointed out both in other Ligurian (Cevasco and Moreno, 2013; Molinari and Montanari, 2018), Italian (Agnoletti et al., 2022; Fiore et al., 2024) and European areas (Tasser et al., 2007; Trosper et al., 2011), evidences of the disappearance of landscapes more 'complex' than today have been provided by our study. This complexity is not only linked to the existence of a landscapes mosaic derived from the cyclical use of management practices (based on the rotation, on the same plot, of grazing, sylviculture and temporary cultivations), but also to historical conflicts between local communities connected to ownership and access rights to environmental resources closely linked to these activities. The earlier abandonment of temporary agricultural practices at Pian Brogione (with a consequent increase of heathlands and pastures already since the end of the 19th century) compared to Moglia del Chirlo (where the presence of agricultural areas - together with the establishment of wet meadows - was recorded until (at least) the beginning of the 20th century) could in fact suggest not only a differentiation in the productive strategies of the two areas, but also a different connection with the ownership. At the end of the 19th century, in fact, while palynological analyses show that the

two areas were characterised by a similar land-use (i.e. presence of hay meadows and pastures), the archival documents mention the productive use of *Moglia del Chirlo* but not of *Pian Brogione*, emphasising the presence of hay-meadows only in the private properties (owned by Fontanigorda families – who claimed the right of use, stressing the economic importance of the area – but located inside the common-lands of Casanova).

Our study also underlined the complexity of applying a multi-analytical approach. The information derived from the archival sources (documenting different strategies used by local actors and connected to ownership and access rights to environmental resources) allowed, in fact, a more articulate interpretation of the pollen diagrams: the reconstruction was not limited to the description of different land-use changes but tried to identify the socio-economic strategies responsible of these variations. At the same time, the palynological results made more difficult the deciphering of historical documents, bringing to light main reasons of lands' appropriation: all of them are, in fact, wetlands, suggesting the importance of water resources' control. Furthermore, by matching multiple sources, it was possible to achieve results not reachable otherwise: biostratigraphical analyses permitted, in fact, to propose a chronology for the construction of the filtering walls recorded by the archaeological investigations at Moglia del Chirlo (concurrent with the establishment of the wet meadows and - probably - also to the appropriation of part of common-lands). As a final point, our outcomes enabled a critical evaluation of the risks correlated to the processes of protection of the environmental heritage, which often take into account only the naturalistic importance but not to the social values responsible for the identification of different areas to be protected. By clarifying the nature, variety and intensity of past human activities that cannot be understood by analysing modern systems alone, the results here presented can increase the ability of decision makers and local stakeholders to anticipate future variations in ecosystems composition and dynamics, helping them to better evaluate the consequences of different conservation and valorisation strategies (Gillson and Marchant, 2014; Kozdasová et al., 2024; Plancher et al., 2024; Szabó et al., 2024). Coordination with governance actions that focus on ecosystem services, human well-being values, management and environment-friendly technologies is in fact a key opportunity for incorporating environmental archaeology and historical perspectives into the sustainability development dialogue, which contains both environmental and social dimensions (Bond and Morrison-Saunders, 2011; Dearing et al., 2012). However, it is important that these studies are integrated into governance structures and planning processes (including adaptive management and policy frameworks) and that the results are presented in accessible formats for different stakeholder groups (i.e. public, private or civil society sector), in order to urge land-users to preserve biodiversity and use natural resources more cautiously (Gelderblom et al., 2003; Jackson et al., 2009).

In agreement with ecological observations (Araújo, 2003; Fischer et al., 2008; Lavorel et al., 2017), our study confirms that the overall floristic richness is closely related to land-use at the two selected sites. Thus, even if promoting natural regeneration of forests in protected areas and concentrating land-use in open areas is important to promote diverse landscapes, it should also be taken into consideration that the maintenance of small wetlands (today considered areas of high naturalistic interest as part of priority habitats, but until the early 2000s only valued for their wild-life and hunting interest) needs different kind of management, due to their site-specific ecological and geophysical conditions and human-environmental interactions (Odgaard et al., 2018). Our aim was not only to characterise main dynamics of bio-diversification processes, but also to bring to light the historical dimension

of the environmental dynamics of southern European mountains, increasingly influenced by the abandonment of historical agrosylvo-pastoral practices. Long welcomed as processes of re-naturalisation, only in recent times, both in research and planning, the negative effects of these dynamics (i.e. loss of historical cultural landscapes, reduction of biodiversity, progressive disappearance of habitats resulting from past management practices of environmental resources, increasing risks of forest fires due to the excessive growth of natural forest formations and increasing risk in terms of hydrogeological disturbance due to the lack of slopes' management) have been finally pointed out, also in connection to issues linked to socio-economic and climatic changes. After decades of abandonment, management actions at Pian Brogione and Moglia del Chirlo may require an experimental re-introduction of historical practices (mowing of ancient grasslands, heathlands and bogs, use of controlled fire to restrain shrubby vegetation and promote the herbaceous layer, restoration of wetlands and their perimeters, etc.) in order to prevent the current pattern of natural forest succession that causes the continuous increase of woodlands (between 2005 and 2015 the total forested area of the Liguria region rose from 69.2% to 73.4%, Gasparini and Tabacchi, 2011; Gasparini et al., 2022), and the consequent loss of part of the environmental and cultural Ligurian heritage.

Acknowledgements

The authors wish to acknowledge the research group of the Laboratory of Archaeology and Environmental History (LASA, an Interdepartmental Centre (DAFIST – Department of Antiquity, Philosophy and History – and DISTAV – Department of Earth, Environment and Life Sciences) of Genoa University) for help during fieldworks, previous research information and fruitful discussions.

Author contributions

Chiara Molinari: Conceptualisation; Data curation; Formal analysis; Investigation; Methodology; Project administration; Validation; Visualisation; Writing – original draft

Bruna Ilde Menozzi: Conceptualisation; Data curation; Formal analysis; Investigation; Visualisation; Writing – review & editing **Carlo Montanari:** Conceptualisation; Data curation; Writing – review & editing

Nicholas Branch: Conceptualisation; Data curation; Writing – review & editing

Anna Maria Stagno: Conceptualisation; Data curation; Funding acquisition; Investigation; Methodology; Project administration; Resources; Writing – review & editing

Funding

The author(s) disclosed receipt of the following financial support for the research, authorship and/or publication of this article: This research and publication have received funding from the European Research Council (ERC) under the European Union's Horizon 2020 research and innovation programme (grant agreement No 853539), ANTIGONE ERC StG 2019 project (https://antigone-erc.eu). *Moglia del Chirlo* coring campaign was carried out in 2015 in the frame of the research project 'ARCHIMEDE – Archaeology of Commons: cultural Heritage and Material Evidence of a Disappearing Europe', funded by the Seventh Framework Programme of the European Union (Marie Curie IEF, G.A. 630095).

ORCID iD

Chiara Molinari https://orcid.org/0000-0001-5813-2637

Supplemental material

Supplemental material for this article is available online.

References

- Abramoff MD, Magalhaes PJ and Ram SJ (2004) Image processing with ImageJ. *Biophotonics International* 11(7): 36–42.
- Agnoletti M, Piras F, Venturi M et al. (2022) Cultural values and forest dynamics: The Italian forests in the last 150 years. *Forest Ecology and Management* 503: 119655.
- Akaike H (1973) Information theory and an extension of the maximum likelihood principle. In: Petrov BN and Csaki F (eds) *Second International Symposium on Information Theory*. Budapest, Hungary: Akademinai Kiado, pp.267–281.
- Anderson DR (2008) Model Based Inference in the Life Sciences: A Primer on Evidence. New York, NY: Springer.
- Araújo MB (2003) The coincidence of people and biodiversity in Europe. *Global Ecology and Biogeography* 12: 5–12.
- Bagnara Mattrel G (1998) Casanova dell'Alta Val Trebbia. Prima parte. Comunità Montana Alta Val Trebbia, Consorzio Agrituristico di Casanova.
- Bal M-C and Métailié J-P (2005) Propositions méthodologiques pour l'étude des feux agro-sylvo-pastoraux en montagne pyrénéenne. Évaluation qualitative et quantitative des résidus d'incendies à partir des analyses pédo-anthracologiques. *Anthropozoologica* 40(1): 81–93.
- Barthelmes A, Prager A and Joosten H (2006) Palaeoecological analysis of *Alnus* wood peats with special attention to non-pollen palynomorphs. *Review of Palaeobotany and Palynology* 141(1–2): 33–51.
- Behre K-E (1981) The interpretation of anthropogenic indicators in pollen diagrams. *Pollen Spores* 23: 225–245.
- Behre K-E (1988) The role of man in European vegetation history. In: Huntley B and Webb T (eds) *Vegetation History. Handbook of Vegetation Science*. Dordrecht, the Netherlands: Springer, pp.633–672.
- Beltrametti G, Cevasco R, Moreno D et al. (2014) Les cultures temporaires, entre longue durée et chronologie fine (Montagne ligure, Italie). In: Rendu C and Viader R (eds) *Cultures temporaires et féodalité. Les rotations culturales et l'appropriation du sol dans l'Europe médiévale et modern*. Toulouse, France: Presses Universitaires du Midi, pp.235–258.
- Beltrametti G, Cevasco R, Stagno AM et al. (2021) The ambiguous nature of the commons: Shifting meanings between archives and field evidence (Upper Trebbia Valley, Liguria, 19th-21st c.). *Quaderni storici* 168 (3): 725–771.
- Berglund BE (ed.) (1986) *Handbook of Holocene Palaeoecology and Palaeohydrology*. Chichester, UK: J. Wiley & Sons.
- Berglund BE, Gaillard M-J, Björkman L et al. (2008) Long-term changes in floristic diversity in southern Sweden: Palynological richness, vegetation dynamics and land-use. *Vegetation History and Archaeobotany* 17: 573–583.
- Binney HA, Gething PW, Nield JM et al. (2011). Tree line identification from pollen data: Beyond the limit? *Journal of Biogeography* 38: 1792–1806.
- Birks HJB and Line JM (1992) The use of rarefaction analysis for estimating palynological richness from quaternary pollenanalytical data. *The Holocene* 2: 1–10.
- Blaauw M and Christen JA (2011) Flexible paleoclimate agedepth models using an autoregressive gamma process. *Bayesian Analysis* 6(3): 457–474.
- Blackford JJ (2000) Charcoal fragments in surface samples following a fire and the implications for interpretation of subfossil charcoal data. *Palaeogeography, Palaeoclimatology, Palaeoecology* 164(1): 33–42.
- Blackford JJ and Innes JB (2006) Linking current environments and processes to fungal spore assemblages: Surface NPM data from woodland environments. *Review of Palaeobotany and Palynology* 141(1–2): 179–187.
- Bond AJ and Morrison-Saunders A (2011) Re-evaluating sustainability assessment: Aligning the vision and the practice. *Environmental Impact Assessment* 31: 1–7.

- Bosi G, Labate D, Rinaldi R et al. (2019) A survey of the late roman period (3rd–6th century AD): Pollen, NPPs and seeds/fruits for reconstructing environmental and cultural changes after the floods in Northern Italy. *Quaternary International* 499: 3–23.
- Bowman DMJS, Balch J, Artaxo P et al. (2011) The human dimension of fire regimes on Earth. *Journal of Biogeography* 38(12): 2223–2236.
- Branch N, Guido MA, Menozzi BI et al. (2003). Prime analisi polliniche per il sito «Moggia di Pian Brogione» (Casanova di Rovegno GE). *Archeologia Postmedievale* 6: 125–131.
- Carcaillet C, Bouvier M, Fréchette B et al. (2001) Comparison of pollen-slide and sieving methods in lacustrine charcoal analyses for local and regional fire history. *The Holocene* 11(4): 467–476.
- Carrión JS and Navarro C (2002) Cryptogam spores and other non-pollen microfossils as sources of palaeoecological information: Case-studies from Spain. *Annales Botanici Fennici* 39(1): 1–14.
- Cevasco R and Molinari C (2009) Microanalysis in woodland historical ecology. Evidences of past leaf fodder production in NW Apennines (Italy). In: Saratsi E and Burgi M (eds) Woodland Cultures in Time and Space: Tales from the Past, Messages for the Future. Athens, Greece: Embryo Publications, pp.147–153.
- Cevasco R and Moreno D (2007) Microanalisi geo-storica o geografia culturale della copertura vegetale? Sull'eredità ambientale dei 'paesaggi culturali'. *Trame nello Spazio: Quaderni di Geografia Storica e Quantitativa* 3: 83–101.
- Cevasco R and Moreno D (2013) Rural landscapes: The historical roots of biodiversity. In: Agnoletti M (ed.) *Italian Historical Rural Landscapes. Cultural Values for the Environment and Rural Development.* Dordrecht, the Netherlands: Environmental History 1, Springer, pp.141–152.
- Cevasco R (2002) La copertura vegetale dell'alta val Trebbia nelle ricognizioni topografiche del Corpo di Stato Maggiore Sardo (1816–1852). Approccio storico all'ecologia dei siti. *Archeologia Postmedievale* 6: 195–214.
- Cevasco R (2007) *Memoria verde: nuovi spazi per la geografia*. Reggio Emilia, Italia: Edizioni Diabasis.
- Cevasco R (2010) Dall'uso del suolo alle pratiche locali: cartografia topografica storica e pianificazione. *Semestrale di studi* e ricerche di geografia 2: 105–120.
- Cevasco R (2012) Archeologia dei versanti montani: l'uso di fonti multiple nella ricerca geografica. In: Dai Prà E (ed.) *Approcci geo-storici e governo del territorio: scenari nazionali ed internazionali*. Milano, Italia: Franco Angeli, pp.385–399.
- Cevasco R (2018) Serratula tinctoria L.: tracce nascoste in una zolla di brughiera. In: Montanari C and Guido MA (eds) Dal documento al terreno. Storia e archeologia dei sistemi agrosilvopastorali. Nuova edizione. Attualità di una proposta storica. Genova, Italia: Genova University Press, pp.337–356.
- Cevasco R (ed.) (2013) La natura della montagna: studi in ricordo di Giuseppina Poggi. Sestri Levante, Italia: Oltre Edizioni.
- Cevasco R, Cevasco A, Menozzi BI et al. (eds) (2010) Progetto 'Interventi di valorizzazione degli habitat prioritari e delle zone umide all'interno del SIC IT331012 Lago Marcotto — Roccabruna — Gifarco — Lago della Nave', Provincia di Genova, Area 11 Sviluppo Territoriale, Sviluppo Sostenibile e Risorse Naturali, Università degli Studi di Genova, LASA Laboratorio di Archeologia e Storia Ambientale sezione geografico storica DISMEC e sezione botanica DIPTERIS. Final unpublished report.
- Cevasco R, Gabellieri N, Montanari C et al. (2019) La Torre di Babele è in Via Balbi n. 6. Il Laboratorio di Archeologia e Storia Ambientale (LASA Università di Genova). In: D'Ascenzo A (ed.) *Laboratori Geografici in rete: ricerca, didattica, progettualità*. Roma, Italia: LabGeo Caraci, pp.141–158.

- Cevasco R, Montanari C, Moreno D et al. (2023) A historical context for rural landscapes: The contribution of Environmental Resources Archaeology (ERA) (NW ITALY). In: Quirós Castillo JA and Narbarte Hernández J (eds) *People and Agrarian Landscapes: An Archaeology of Postclassical Local Societies in the Western Mediterranean*. Oxford, UK: Archaeopress Publishing Ltd, pp.71–110.
- Clark JS, Lynch J, Stocks B et al. (1998) Relationships between charcoal particles in air and sediments in west-central Siberia. *The Holocene* 8(1): 19–29.
- Cugny C, Mazier F and Galop D (2010) Modern and fossil non-pollen palynomorphs from the Basque mountains (western Pyrenees, France): The use of coprophilous fungi to reconstruct pastoral activity. *Vegetation History and Archaeobotany* 19: 391–408.
- Dambrine E, Dupouey JL, Laüt L et al. (2007) Present forest biodiversity patterns in France related to former Roman agriculture. *Ecology* 88: 1430–1439.
- Dearing JA, Yang X, Dong X et al. (2012) Extending the time scale and range of ecosystem services through paleoenvironmental analyses, exemplified in the lower Yangtze basin. *PNAS U.S.A.* 109(18): E1111–20.
- Deza-Araujo M, Morales-Molino C, Tinner W et al. (2020) A critical assessment of human-impact indices based on anthropogenic pollen indicators. *Quaternary Science Reviews* 236: 106291.
- Di Rita F, Celant A and Magri D (2010) Holocene environmental instability in the wetland north of the Tiber delta (Rome, Italy): Sea-lake-man interactions. *Journal of Paleolimnology* 44(1): 51–67.
- Diekmann M (2003) Species indicator values as an important tool in applied plant ecology a review. *Basic and Applied Ecology* 4: 493–506.
- Doveri F (2004) Fungi fimicoli italici. Trento, Italia: A.M.B.
- Edwards KJ and MacDonald GM (1991). Holocene palynology: II human influence and vegetation change. *Progress in Physical Geography: Earth and Environment* 15(4): 364–391.
- Eggermont H and Heiri O (2012) The chironomid-temperature relationship: Expression in nature and palaeoenvironmental implications. *Biological Reviews* 87: 430–456.
- Ellis EC, Gauthier N, Goldewijk KK et al. (2021) People have shaped most of terrestrial nature for at least 12,000 years. *Proceedings of the National Academy of Sciences of the United States of America (PNAS)* 118(17): e2023483118.
- Ellis MB and Ellis JP (1998) Microfungi on Miscellaneous Substrates. An Identification Handbook. Slough, UK: Richmond Publishing.
- Ellis MB (1971) *Dematiaceous Hyphomycetes*. Surrey: Commonwealth Mycological Institute.
- Elter P, Lasagna S, Marroni M et al. (2005) Note illustrative della Carta Geologica d'Italia alla scala 1:50.000, foglio 215 'Bedonia'. APAT, Servizio Geologico d'Italia, Roma. http://www.isprambiente.gov.it/Media/carg/note_illustrative/215_Bedonia.pdf
- Elter P, Marroni M and Pandolfi L (2015) Foglio 214 'Bargagli' della Carta Geologica d'Italia in scala 1:50.000. Istituto Superiore per la Protezione e Ricerca Ambientale (ISPRA). https://www.isprambiente.gov.it/Media/carg/note_illustrative/214_Bargagli.pdf
- Feeser I and O'Connell M (2010) Late-Holocene land-use and vegetation dynamics in an upland karst region based on pollen and coprophilous fungal spore analyses: An example from the Burren, western Ireland. *Vegetation History and Archaeobotany* 19(5): 409–426.
- Feurdean A, Parr CL, Tanțău I et al. (2013) Biodiversity variability across elevations in the Carpathians: Parallel change with land-scape openness and land use. *The Holocene* 23(6): 869–881.

- Fiore B, Piras F and Santoro A (2024) Decline and restoration of a typical silvo-pastoral mountain landscape in the Italian Apennines. The case of Moscheta in Tuscany. *Trees, Forests and People* 16: 100529.
- Fischer M, Rudmann-Maurer K and Jürg Stöcklin AW (2008) Agricultural land use and biodiversity in the Alps. *Mountain Research and Development* 28(2): 148–155.
- Florenzano A (2019) The history of pastoral activities in S Italy inferred from palynology: A long-term perspective to support biodiversity awareness. *Sustainability* 11: 404.
- Gardner JJ and Whitlock C (2001) Charcoal accumulation following a recent fire in the Cascade Range, northwestern USA, and its relevance for fire-history studies. *The Holocene* 11: 541–549.
- Gasparini P and Tabacchi G (eds) (2011) L'Inventario Nazionale delle foreste e dei serbatoi forestali di Carbonio INFC 2005. Secondo inventario forestale nazionale italiano. Metodi e risultati. Ministero delle Politiche Agricole, Alimentari e Forestali, Corpo Forestale dello Stato; Consiglio per la Ricerca e la Sperimentazione in Agricoltura, Unità di Ricerca per il Monitoraggio e la Pianificazione Forestale. Milano, Italia: Edagricole.
- Gasparini P, Di Cosmo L, Floris A et al. (2022) Italian National Forest Inventory—Methods and Results of the Third Survey/Inventario Nazionale Delle Foreste e Dei Serbatoi Forestali Di Carbonio-Metodi e Risultati Della Terza Indagine. Cham, Switzerland: Springer Nature.
- Gauthier E and Jouffroy-Bapicot I (2021) Detecting Human Impacts: Non-Pollen Palynomorphs as Proxies for Human Impact on the Environment. London, UK: Geological Society, Special Publications: SP511-2020–2054.
- Gelderblom CM, van Wilgen BW, Nel JL et al. (2003) Turning strategy into action: Implementing a conservation action plan in the Cape Floristic Region. *Biological Conservation* 112(1–2): 291–297.
- Gelorini V, Verbeken A, van Geel B et al. (2011) Modern non-pollen palynomorphs from East African lake sediments. *Review of Palaeobotany and Palynology* 164: 143–173.
- Gillson L and Marchant R (2014) From myopia to clarity: Sharpening the focus of ecosystem management through the lens of palaeoecology. *Trends in Ecology & Evolution* 29: 317–325.
- Grimm EC (1987) CONISS: A FORTRAN 77 program for stratigraphically constrained cluster analysis by the method of incremental sum of squares. *Computer & Geosciences* 13: 13–35.
- Grömping U (2006) Relative importance for linear regression in R: The package relaimpo. *Journal of Statistical Software* 17(1): 1–27.
- Guido MA, Menozzi BI, Bellini C et al. (2013) A palynological contribution to the environmental archaeology of a Mediterranean mountain wetland (North West Apennines, Italy). *The Holocene* 23(11): 1517–1527.
- Guido MA, Scipioni S and Montanari C (2002) Il paesaggio colturale nei dintorni di Casanova di Rovegno (Ge) dal VII-VIII sec. d.C.: dati archeobotanici per l'area di Pian delle Groppere. Archeologia Postmedievale 6: 117–124.
- Haas JN (1996) Neorhabdocoela oocytes palaeoecological indicators found in pollen preparations from Holocene freshwater lake sediments. Review of Palaeobotany and Palynology 91: 371–382.
- Halsall KM, Ellingsen VM, Asplund J et al. (2018) Fossil charcoal quantification using manual and image analysis approaches. *The Holocene* 28(8): 1345–1353.
- Hawksworth DL, van Geel B and Wiltshire PEJ (2016). The enigma of the *Diporotheca* palynomorph. *Review of Palaeobotany and Palynology* 235(165): 94–98.
- Heyerdahl EK, Morgan P and Riser JP (2008). Multi-season climate synchronized historical fires in dry forests (1650–1900), northern Rockies, U.S.A. *Ecology* 89: 705–716.

- Hjelle KL, Kaland S, Kvamme M et al. (2012) Ecology and long-term land-use, palaeoecology and archaeology e the usefulness of interdisciplinary studies for knowledge-based conservation and management of cultural landscapes. *International Journal of Biodiversity Science. Ecosystem Services & Management* 8(4): 321–337.
- Holm S (1979) A simple sequentially rejective multiple test procedure. *Scandinavian Journal of Statistics* 6: 65–70.
- Huntley BJ and Webb T (eds) (1988) *Vegetation History*. Dordrecht, the Netherlands: Kluwer Academic Publishers.
- Jackson ST, Gray ST and Shuman B (2009) Paleoecology and resource management in a dynamic landscape: Case studies from the Rocky Mountain headwaters. In: Dietl GP and Flessa KW (eds) Conservation Paleobiology: Using the Past to Manage for the Future. Boulder, CO: Paleontological Society Papers 15, pp.61–80.
- Jaklitsch WM, Fournier J, Dai DQ et al. (2015) Valsaria and the valsariales. *Fungal Diversity* 73(1): 159–202.
- Jankovska V and Komarek J (2000) Indicative value of *Pediastrum* and other coccal green algae in palaeoecology. *Folia Geobotanica* 35: 59–82.
- Keller F, Lischke H, Mathis T et al. (2002) Effects of climate, fire, and humans on forest dynamics: Forest simulations compared to the palaeological record. *Ecological Modelling* 152: 109–127.
- Kozdasová A, Galčanová Batista L, Hédl R et al. (2024) Coppice reintroduction in the Czech Republic: Extent, motivation and obstacles. European Journal of Forest Research 143: 305–317.
- Kuhry P (1997) The palaeoecology of a treed bog in western boreal Canada: A study based on microfossils, macrofossils and physico-chemical properties. *Review of Palaeobotany and Palynology* 96: 183–224.
- Kvamme M and Kaland PE (2009) Prescribed burning of coastal heathlands in western Norway: History and present-day experiences. *International Forest Fire News* 38: 35–50.
- Lavorel S, Grigulis K, Leitinger G et al. (2017) Historical trajectories in land use pattern and grassland ecosystem services in two European alpine landscapes. *Regional Environmental Change* 17: 2251–2264.
- Li M, Xu Q, Zhang S et al. (2015) Indicator pollen taxa of humaninduced and natural vegetation in northern China. *The Holocene* 25(4): 686–701.
- Lindeman RH, Merenda PF and Gold RZ (1980) Introduction to Bivariate and Multivariate Analysis. Glenview, IL: Scott, Foresman.
- Liu B, Booth RK, Escobar J et al. (2019) Ecology and paleoenvironmental application of testate amoebae in peatlands of the high-elevation Colombian páramo. *Quaternary Research* 92(1): 14–32.
- Long CJ, Whitlock C, Bartlein PJ et al. (1998) A 9000-year fire history from the Oregon Coast Range, based on a high-resolution charcoal study. *Canadian Journal of Forest Research* 28: 774–787.
- López-Sáeza JA, Pérez-Díaz S, Rodríguez-Ramírez A et al. (2018) Mid-late Holocene environmental and cultural dynamics at the South-west tip of Europe (Doňana National Park, SW Iberia, Spain). *Journal of Archaeological Science: Reports* 22: 58–78.
- Maggi R, Montanari C and Moreno D (eds) (2002) Atti del Seminario Internazionale 'L'approccio storico-ambientale al patrimonio rurale delle aree protette', materiali di studio dal '2nd Workshop on Environmental History and Archaeology', Torriglia e Montebruno (GE), 21–22 maggio 2002. *Archeologia Postmedievale* 6: 9–214.
- Marullo E (2002) Risorse pastorali dell'alta val Trebbia nella cartografia topografica alla metà del XIX secolo. *Archeologia Postmedievale* 6: 103–110.

Mazier F, Galop D, Gaillard MJ et al. (2009) Multidisciplinary approach to reconstructing local pastoral activities – An example from the Pyrenean Mountains (Pays Basque). *The Holocene* 19(2): 171–188.

- Meltsov V, Poska A, Vad Odgaard B et al. (2011) Palynological richness and pollen sample evenness in relation to local floristic diversity in southern Estonia. *Review of Palaeobotany and Palynology* 166(3): 344–351.
- Menozzi BI and Montanari C (2010) La storia della vegetazione come informazione di base e tracce di attività di gestione: analisi biostratigrafiche a Pian Brogione (Sito 3). In: Cevasco R, Cevasco A, Menozzi B et al. (eds) *Progetto 'Interventi di valorizzazione degli habitat prioritari e delle zone umide all'interno del SIC IT331012 Lago Marcotto Roccabruna Gifarco Lago della Nave', Provincia di Genova, Area 11 Sviluppo Territoriale, Sviluppo Sostenibile e Risorse Naturali, Università degli Studi di Genova, LASA, sezione geograficostorica (DISMEC) e sezione botanica (DIPTERIS).*
- Mensing SA, Schoolman E, Tunno I et al. (2018) Historical ecology reveals landscape transformation coincident with cultural development in central Italy since the Roman Period. Scientific Reports 8: 2138.
- Mercuri AM, Mazzanti M, Florenzano A et al. (2013) Anthropogenic pollen indicators (API) from archaeological sites as local evidence of human-induced environments in the Italian peninsula. *Annali di Botanica* 3: 143–153.
- Metailie J-P and Faerber J (2003) Quinze années de gestion des feux pastoraux dans les Pyrénées: du blocage à la concertation. *Sud-Ouest Européen* 16: 37–51.
- Mitchell EAD, van der Knaap WO, van Leeuwen JFN et al. (2001) The palaeoecological history of the Praz-Rodet bog (Swiss Jura) based on pollen, plant macrofossils and testate amoebae (Protozoa). *The Holocene* 11(1): 65–80.
- Molinari C and Montanari C (2016) Interdisciplinary approach for reconstructing an alder-based historical agricultural practice of the Eastern Ligurian Apennines (NW Italy). *Environmental Archaeology* 21(1): 31–44.
- Molinari C and Montanari C (2018) The disappearance of cultural landscapes: The case of wooded-meadows in the Ligurian Apennines (NW Italy). *Interdisciplinaria Archaeologica* 9(2): 157–167.
- Moneta V and Parola C (eds) (2014) Oltre la naturalizzazione. Studi di ecologia storica per la riqualificazione dei paesaggi rurali. Sestri Levante, Italy: Oltre Edizioni.
- Montanari C and Stagno AM (2015) Archeologia delle risorse: tra archeologia ambientale, ecologia storica e archeologia rurale. *Il Capitale Culturale: Studies on the Value of Cultural Heritage* 12: 503–536.
- Moore PD, Webb JA and Collinson ME (1991) *Pollen Analysis*. Oxford, UK: lackwell Scientific.
- Moreno D (1990) Dal documento al terreno: storia e archeologia dei sistemi agro-silvo-pastorali. Bologna, Italia: Il Mulino.
- Moreno D, Cevasco R, Guido MA et al. (2005) L'approccio storico-archeologico alla copertura vegetale: il contributo dell'archeologia ambientale e dell'ecologia storica. In: Caneva G (ed.) La biologia vegetale per i beni culturali, conoscenza e valorizzazione, vol. II. Firenze, Italia: Nardini Editore, pp.463–498.
- Moreno D, Croce GF and Montanari C (1992) Antiche praterie appenniniche. In: Maggi R (ed.) *Archeologia preventiva lungo il percorso di un metanodotto: il tratto Genova-derivazione per Recco*. Genova, Italia: Quaderni della Soprintendenza Archeologica della Liguria 4, Ministero per i Beni Culturali e Ambientali, Soprintendenza Archeologica della Liguria, pp.159–176.
- Mudie PJ, Rochon A, Aksu AE et al. (2002) Dinoflagellate cysts, freshwater algae and fungal spores as salinity indicators in Late Quaternary cores from Marmara and Black seas. *Marine Geology* 190: 203–231.

Novenko E, Shilov P, Khitrov D et al. (2017) The last hundred years of land use history in the southern part of Valdai Hills (European Russia): Reconstruction by pollen and historical data. *Studia Quaternaria* 34(2): 73–81.

- Nowak B (1987) Untersuchungen zur Vegetation Ostliguriens (Italien). *Dissertation Botanic Band* 3: 1–259.
- Odgaard BV (1999) Fossil pollen as a record of past biodiversity. *Journal of Biogeography* 26: 7–17.
- Odgaard BV (2001) Palaeoecological perspectives on pattern and process in plant diversity and distribution adjustments: A comment on recent developments. *Diversity and Distribution* 7: 197–201.
- Odgaard MV, Dalgaard T, Bøcher PK et al. (2018) Site-specific modulators control how geophysical and socio-technical drivers shape land use and land cover. *Geography and Environ*ment 5(2): 1–15.
- Ohlson M and Tryterud E (2000) Interpretation of the charcoal record in forest soils: Forest fires and their production and deposition of macroscopic charcoal. *The Holocene* 10: 519–525.
- Pals JP, van Geel B and Delfos A (1980) Palaeoecological studies in the Klokkeweel bog near Hoogkarspel (prov of Noord-Holland). *Review of Palaeobotany and Palynology* 30: 371–418.
- Payne RJ, Lamentowicz M, der Knaap VWO et al. (2012) Testate amoebae in pollen slides. Review of Palaeobotany and Palynology 173: 68–79.
- Parola C (2012) Gli archivi biologici come fonte per la storia delle risorse della montagna ligure. Doctoral Dissertation, Università degli Studi di Genova.
- Patterson WA III, Edwards KJ and MacGuire DJ (1987) Microscopic charcoal as a fossil indicator of fire. *Quaternary Science Review* 6: 3–23.
- Pem D, Hyde KD, Doilom M et al. (2019) Multigene phylogenetic analyses to establish new *Valsaria* species and taxonomic significance of spore ornamentation. *PLoS One* 14(6): e0217982.
- Pesaresi S, Biondi E and Casavecchia S (2017) Bioclimates of Italy. *Journal of Maps* 13(2): 955–960.
- Peterken GF (1975) Historical approach to woodland ecology and management. In: Peterken GF and Welch RC (eds) *Bed*ford Purlieus: Its History, Ecology and Management (Monks Wood Experimental Station Symposium 7). Monks Wood, UK: Institute of Terrestrial Ecology, pp.3–4.
- Pini R, Ravazzi C, Raiteri L et al. (2017) From pristine forests to high-altitude pastures: An ecological approach to prehistoric human impact on vegetation and landscapes in the western Italian Alps. *Journal of Ecology* 105: 1580–1597.
- Piovesan G, Mercuri A and Mensing SA (2018) The potential of paleoecology for functional forest restoration planning: Lessons from Late-Holocene Italian pollen records. *Plant Biosys*tems 152(3): 508–514.
- Plancher C, Mazier F, Houet T et al. (2024), BACKLAND: Spatially explicit and high-resolution pollen-based BACKward LAND-cover reconstructions. *Ecography* 2: e06853.
- Prager A, Barthelmes A, Theuerkauf M et al. (2006) Non-pollen palynomorphs from modern Alder carrs and their potential for interpreting microfossil data from peat. *Review of Palaeobotany and Palynology* 141(1–2): 7–31.
- Prager A, Theuerkauf M, Couwenberg J et al. (2012) Pollen and non-pollen palynomorphs as tools for identifying alder carr deposits: A surface sample study from NE-Germany. *Review* of *Palaeobotany and Palynology* 186: 38–57.
- Quaini M (2018) Per una archeologia della ecologia storica italiana: A proposito di rapporti tra geografia, ecologia e storia. In: Montanari C and Guido MA (eds) Dal documento al terreno. Storia e archeologia dei sistemi agro-silvopastorali. Nuova edizione. Attualità di una proposta storica. Genova, Italia: Genova University Press, pp.289–304.

- Rackham O (1980) Ancient Woodland: Its History, Vegetation and Uses in England. London, UK: Edward Arnold.
- Rackham O (1994) *The Illustrated History of the Countryside*. London, UK: Weidenfeld & Nicolson.
- Raggio O (1990) Faide e parentele. Lo stato genovese visto dalla Fontanabuona. Torino, Italia: Einaudi.
- Raggio O (1992) Forme e pratiche di appropriazione delle risorse. Casi di usurpazione delle comunaglie in Liguria. *Quaderni storici* 79: 135–169.
- Raggio O (2018) Feuds and State Formation, 1550–1700: The Backcountry of the Republic of Genoa. New York, NY: Palgrave Macmillan.
- Reille M (1992–1995) *Pollen et spores D'Europe et D'Afrique du Nord*. Marseille, France: Laboratoire de Botanique Historique et Palynologie.
- Revelles J and van Geel B (2016) Human impact and ecological changes in lakeshore environments. The contribution of non-pollen palynomorphs in Lake Banyoles (NE Iberia). *Review of Palaeobotany and Palynology* 232: 81–97.
- Revelles J (2021) The role of palynology in archaeo-ecological research: Reconstructing human-environment interactions during Neolithic in the western Mediterranean. *Applied Sciences* 11: 4073.
- Roberts N, Fyfe RM, Woodbridge J et al. (2018) Europe's lost forests: A pollen-based synthesis for the last 11,000 years. *Scientific Reports* 8: 716.
- Roberts N, Woodbridge J, Palmisano A et al. (2019) Mediterranean landscape change during the Holocene: Synthesis, comparison and regional trends in population, land cover and climate. *The Holocene* 29(5): 923–937.
- Ruiz I and Sanz-Sánchez MJ (2020) Effects of historical landuse change in the mediterranean environment. *Science of the Total Environment* 732: 139315.
- Sadori L, Bertini A, Combourieu-Nebout N et al. (2013) Palynology and mediterranean vegetation history. *Flora Mediterranea* 23: 141–156.
- Samartin S, Heiri O, Joos F et al. (2017) Warm Mediterranean mid-Holocene summers inferred from fossil midge assemblages. *Nature Geoscience* 10(3): 207–212.
- Schneider CA, Rasband WS and Eliceiri KW (2012) NIH Image to ImageJ: 25 years of image analysis. *Nature Methods* 9: 671–675.
- Scott L (1992) Environmental implications and origin of microscopic *Pseudoschizaea* Thiergart and Frantz Ex R. Potonie emend in sediments. *Journal of Biogeography* 19(4): 349–354.
- Seppä H (1998) Postglacial trends in palynological richness in the northern Fennoscandian tree-line area and their ecological interpretation. *The Holocene* 8(1): 43–53.
- Shumilovskikh LS and van Geel B (2020) Non-pollen palynomorphs. In: Henry AG (ed.) *Handbook for the Analysis of Micro-Particles in Archaeological Samples*. Berlin, Germany: Springer International Publishing, pp.65–94.
- Shumilovskikh LS, Schlütz F, Achterberg I et al. (2015) Nonpollen palynomorphs from mid-holocene peat of the raised bog borsteler moor (Lower Saxony, Germany). *Studia Quaternaria* 32(1): 5–18.
- Shumilovskikh LS, Shumilovskikh ES, Schlütz F et al. (2022) NPP-ID: Non-pollen palynomorph image database as a research and educational platform. *Vegetation History and Archaeobotany* 31: 323–328.
- Stagno AM and Molinari C (2014) Insediamenti e risorse dell'allevamento nell'Appennino Ligure (XVII-XIX secolo). In: Avanzini M and Salvador I (eds) *Antichi pastori: sopravvivenze, tradizione orale, storia, tracce nel paesaggio e archeologia: atti della tavola rotonda, Bosco Chiesanuova (VR), 26–27 ottobre 2013.* Trento, Italia: Museo delle Scienze di Trento, pp.9–30.

Stagno AM and Tigrino V (2020) Borderline landscapes Ligurian hillsides and shores between environmental history and archaeology (18th to 21st centuries). *Annali Dell'istituto Storico Italo-Germanico in Trento* 46(2): 20–54.

- Stagno AM (2009) Archeologia rurale: spazi e risorse: approcci teorici e casi di studio. Doctoral Dissertation, Università degli Studi di Genova.
- Stagno AM (2013) I progetti di ricerca del LASA (1992–2010).
 In: Cevasco R (ed.) La natura della montagna: studi in ricordo di Giuseppina Poggi. Sestri Levante, Italia: Oltre Edizioni, pp.273–328.
- Stagno AM (2015) Archeologia delle terre di uso collettivo: approcci di studio per la ricostruzione degli usi multipli e dei conflitti nella montagna europea. In: Arthur P and Imperiale ML (eds) VII Congresso Nazionale di Archeologia Medievale (Lecce 2015), vol. 1. Firenze, Italia: All'Insegna del Giglio, pp.98–103.
- Sugita S (2007) Theory of quantitative reconstruction of vegetation. I. Pollen from large sites REVEALS regional vegetation composition. *The Holocene* 17(2): 229–241.
- Szabó P, Bobek P, Dudová L et al. (2024) From oxen to tourists: The management history of subalpine grasslands in the Sudeten mountains and its significance for nature conservation. *The Anthropocene Review*. https://dx.doi.org/10.1177/20530196241266227
- Tasser E, Walde J, Tappeiner U et al. (2007) Land-use changes and natural reforestation in the Eastern Central Alps. Agriculture, Ecosystems & Environment 118: 115–129.
- Tigrino V and Rocca M (2017) Feudi imperiali e località. La moltiplicazione dei luoghi nell'Appennino Ligure di Antico Regime. In: Taddei E, Schnettger M and Rebitsch R (eds) «Reichsitalien» in Mittelalter und Neuzeit/«Feudi imperiali italiani» nel Medioevo e nell'Età Moderna. Innsbruck-Wien-Bozen, Austria: StudienVerlag, pp. 153–173.
- Tigrino V (2007) Giurisdizione e transiti nei 'feudi di montagna' dei Doria-Pamphilj alla fine dell'Antico Regime. In: Torre A (ed.) Per vie di terra: movimenti di uomini e di cose nella società di antico regime. Milano, Italia: Franco Angeli, pp.161–183.
- Tigrino V, Beltrametti G, Stagno AM et al. (2013) Terre collettive e insediamenti in alta val Trebbia (Appennino Ligure): la definizione della località tra sette e novecento. In: Nervi P (ed.) Archivio Scialoja-Bolla. Annali del Centro studi e documentazione sui demani civici e le proprietà collettive. Milano, Italia: Giuffré, pp.105–156.
- Tinner W, Conedera M, Ammann B et al. (1998) Pollen and charcoal in lake sediments compared with historically documented forest fires in southern Switzerland since AD 1920. *The Holocene* 8: 31–42.
- Trosper L, Parrotta AJ, Agnoletti M et al. (2011) The unique character of traditional forest-related knowldege: Threats and challanges ahead. In: Parrotta JA and Trosper RL (eds) *Tra*ditional Forest- Related Knowledge. Dordrecht, the Netherlands: Springer Verlag, pp.563–588.
- Vagge I and Mariotti MG (2010) Le serie di vegetazione della Regione Liguria. In: Blasi C (ed.) La vegetazione d'Italia, Con Carta delle Serie di Vegetazione, scala 1:500 000. Roma, Italia: Palombi & Partner S.r.l., pp.165–179.
- Valsecchi V, Carraro G, Conedera M et al. (2010) Late-Holocene vegetation and land-use dynamics in the Southern Alps (Switzerland) as a basis for nature protection and forest management. *The Holocene* 20(4): 483–495.

- Van der Wiel AM (1982) A palaeoecological study of a section from the foot of the Hazendonk (Zuid-Holand, the Netherlands) based on the analysis of pollen, spores and macroscopic plant remains. *Review of Palaeobotany and Palynology* 38: 35–90
- Van Geel B and Aptroot A (2006) Fossil ascomycetes in quaternary deposits. *Nova Hedwigia* 82: 313–329.
- Van Geel B (1978) A palaeoecological study of Holocene peat bog sections in Germany and the Netherlands, based on the analysis of pollen, spores and macro- and microscopic remains of fungi, algae cormophytes and animals. *Review of Palaeobotany and Palynology* 25: 1–120.
- Van Geel B, Bohncke SJP and Dee H (1981) A palaeoecological study of an upper Late Glacial and Holocene sequence from 'De Borchert', the Netherlands. *Review of Palaeobotany and Palynology* 31: 367–448.
- Van Geel B, Buurman J, Brinkkemper O et al. (2003) Environmental reconstruction of a Roman Period settlement site in Uitgeest (The Netherlands), with special reference to coprophilous fungi. *Journal of Archaeological Science* 30: 873–883.
- Van Geel B, Coope GR and van der Hammen T (1989) Palaeoecology and stratigraphy of the Lateglacial type section at Usselo (The Netherlands). Review of Palaeobotany and Palynology 60: 25–129.
- Van Geel B, Hallewas DP and Pals JP (1983) A late Holocene deposit under the Westfriese Zeedijk near Enkhuizen (Prov. of Noord-Holland, The Netherlands): Palaeoecological and archaeological aspects. Review of Palaeobotany and Palynology 38: 269–335.
- Van Geel B, Odgaard BV and Ralska-Jasiewiczowa M (1996) Cyanobacteria as indicators of phosphate-eutrophication of lakes and pools in the past. *Pact* 50: 399–415.
- Van Geel B, Zazula GD and Schweger CE (2007) Spores of coprophilous fungi from under the Dawson tephra (25,300 14C years BP), Yukon Territory, northwestern Canada. *Palaeogeography, Palaeoclimatology, Palaeoecology* 252(3–4): 481–485.
- Vera FWM (2000) Grazing Ecology and Forest History. Wallingford, UK: CAB International.
- Veski S, Koppel K and Poska A (2005) Integrated palaeoecological and historical data in the service of fine-resolution land use and ecological change assessment during the last 1000 years in Rõuge, southern Estonia. *Journal of Biogeography* 32: 1473–1488.
- Whitlock C and Larsen CPS (2001) Charcoal as a fire proxy. In: Smol JP, Birks HJB and Last WM (eds) *Tracking Environ-mental Change Using Lake Sediments: Terrestrial, Algal, and Siliceous Indicators*, 3. Dordrecht, the Netherlands: Kluwer Academic Publishers, pp.75–97.
- Whitlock C and Millspaugh SH (1996) Testing assumptions of fire history studies: An examination of modern charcoal accumulation in Yellowstone National Park. *The Holocene* 6: 7–15.
- Wieckowska-Lüth M, Kirleis W and Schmütz K (2020) Non-pollen palynomorphs database. https://www.wikis.uni-kiel.de/non_pollen_palynomorphs/doku.php/home (accessed 10 August 2023).
- Zuur AF, Ieno EN, Walker NJ et al. (2009) Mixed Effects Models and Extensions in Ecology with R. New York, NY: Springer.